

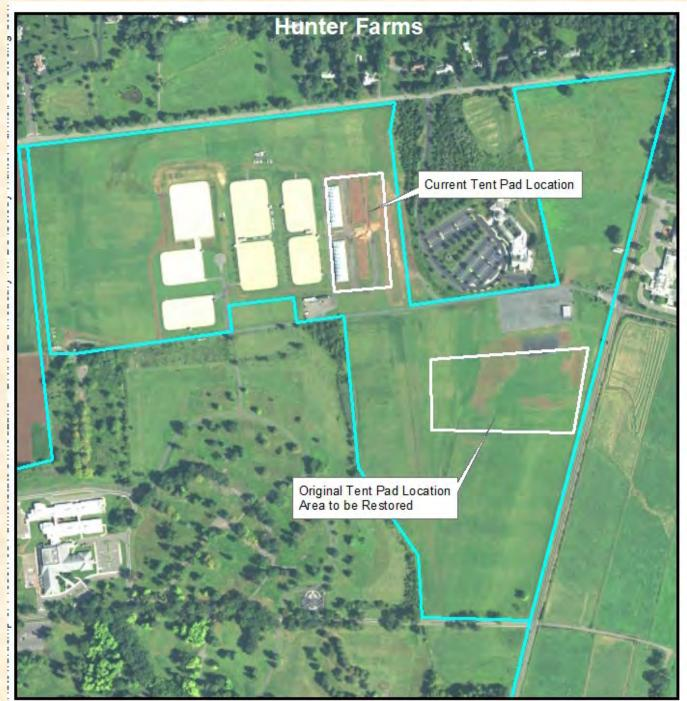
Please submit public comments to sadc@ag.nj.gov

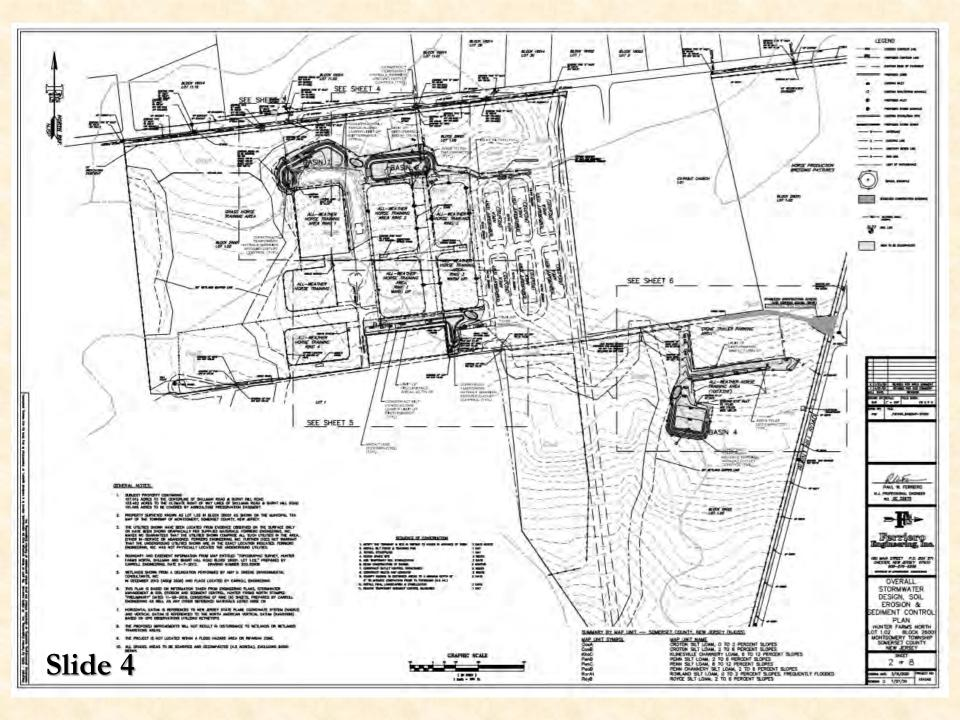
Old Business



Slide 2

Hunter Farms
Block 26001 Lot 1.02
Montgomery Twp.
Somerset County







Slide 5

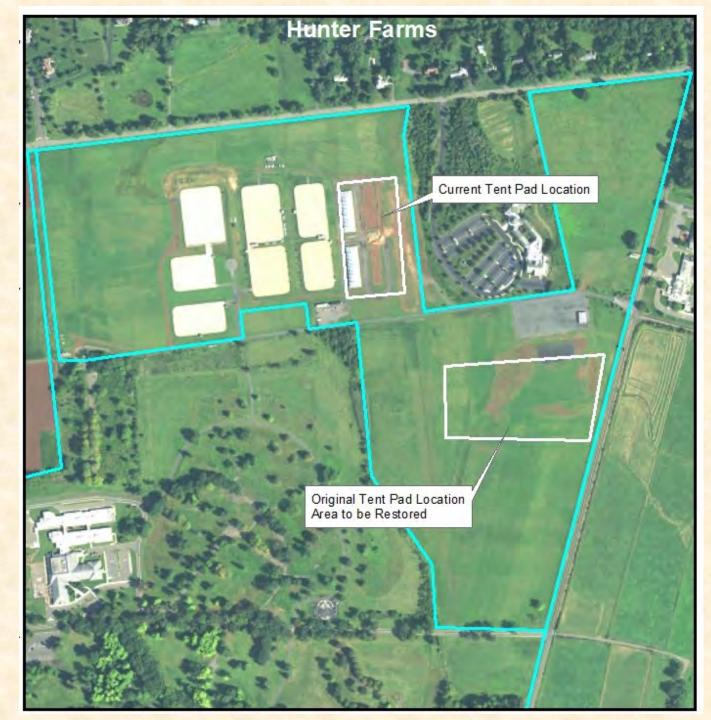




Slide 7



Hunter Farms
Block 26001 Lot 1.02
Montgomery Twp.
Somerset County



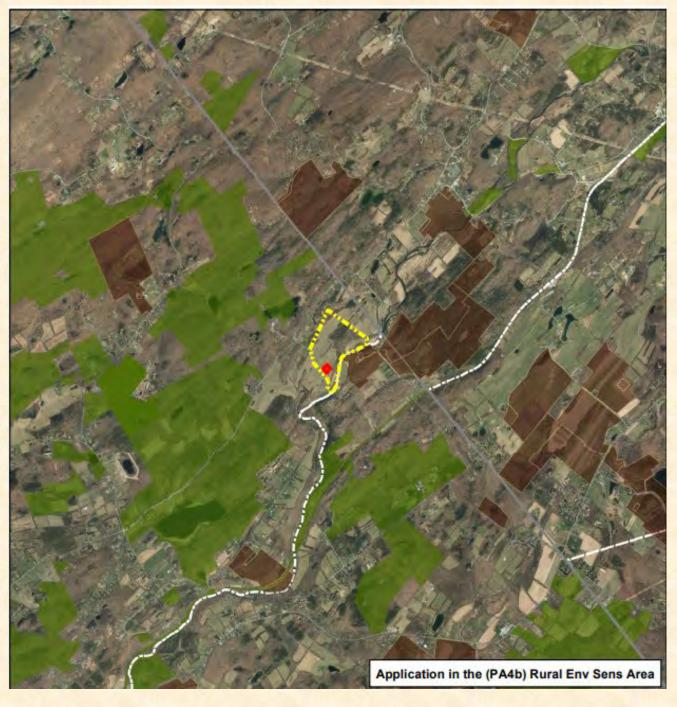
Acquisition Final Approvals



Slide 10

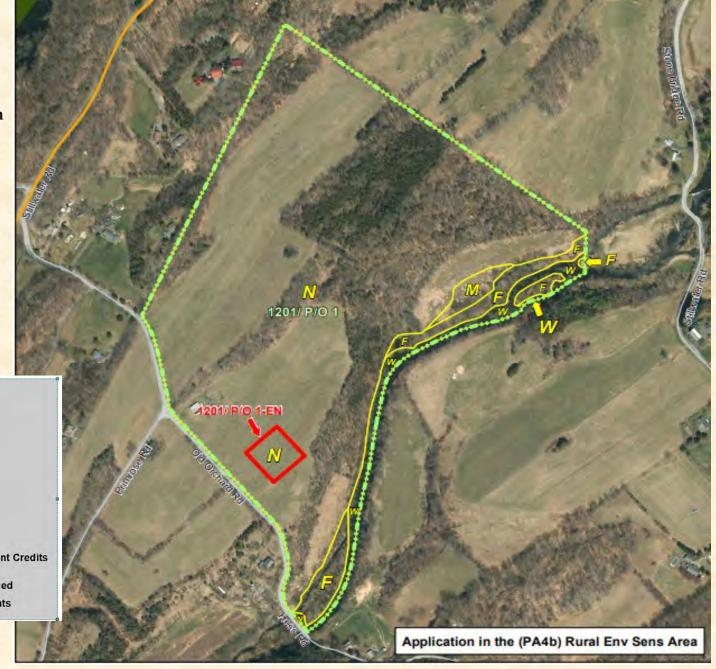
7 Old Orchard Rd LLC 75.3 Easement Acres Hardwick Twp, Warren County 1 ac nonseverable exception 50% in hay





Slide 11

7 Old Orchard Rd LLC
75.3 Easement Acres
Hardwick Twp, Warren
County
1 ac nonseverable exception
50% in hay



EN - (Non-Severable) Exception

Wetlands Boundaries

Primary - Limited Access

Federal or State Hwys

County Roads

Municipal/Local Roads

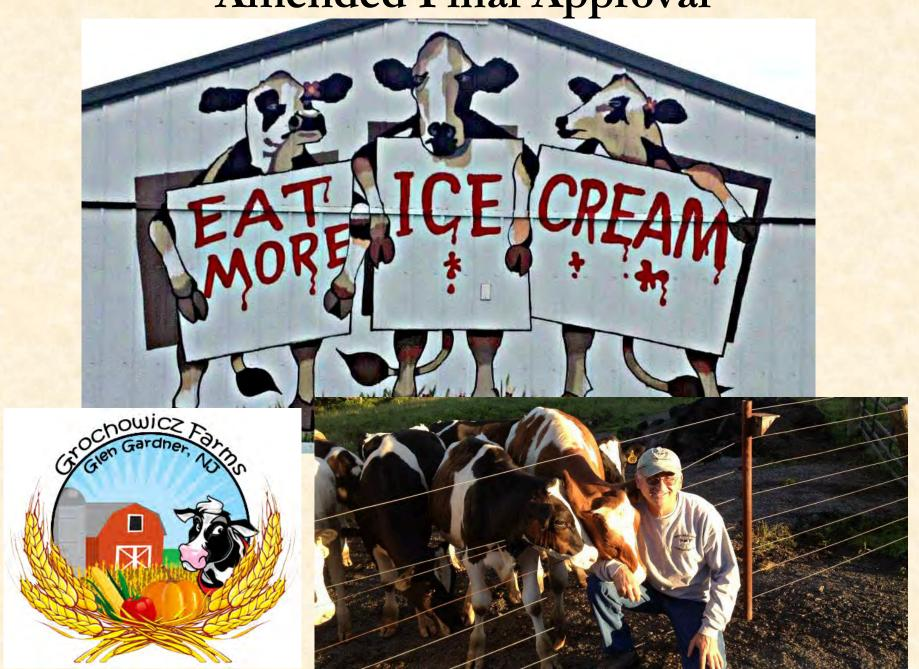
Highlands (or Pinelands) Development Credits

Municipal, County and Non-Profit
Preserved Open Space, State Owned
Conservation Easements, & State
Owned O/S & Recreation Easements

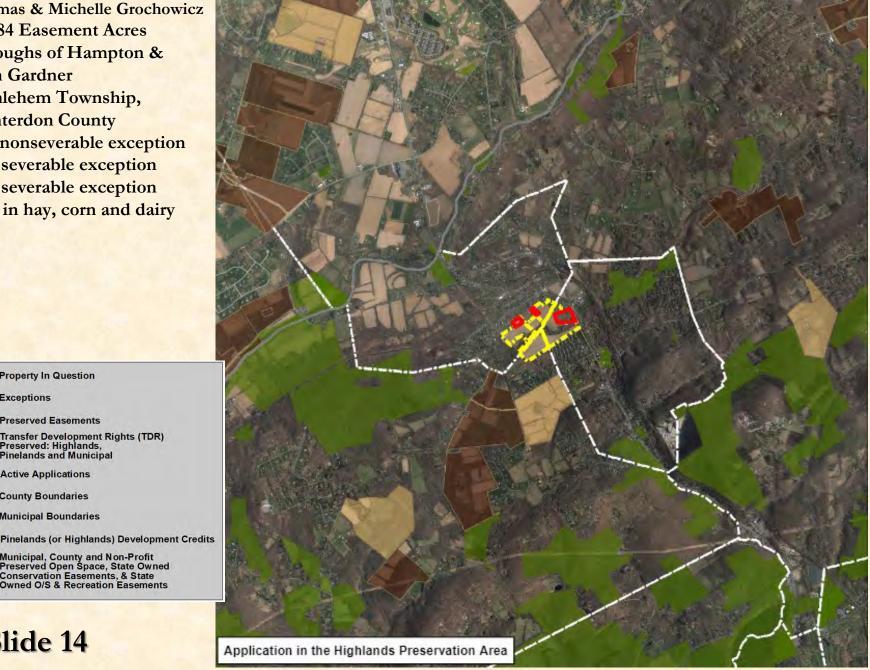
Property In Question

Slide 13

Amended Final Approval



Thomas & Michelle Grochowicz 78.684 Easement Acres Boroughs of Hampton & Glen Gardner Bethlehem Township, **Hunterdon County** 1 ac nonseverable exception 2 ac severable exception 7 ac severable exception 80% in hay, corn and dairy



Slide 14

Property In Question

Preserved Easements

Active Applications County Boundaries Municipal Boundaries

Transfer Development Rights (TDR) Preserved: Highlands, Pinelands and Municipal

Municipal, County and Non-Profit Preserved Open Space, State Owned Conservation Easements, & State Owned O/S & Recreation Easements

Exceptions

Thomas & Michelle Grochowicz
78.684 Easement Acres
Boroughs of Hampton &
Glen Gardner
Bethlehem Township,
Hunterdon County
1 ac nonseverable exception
2 ac severable exception
7 ac severable exception
80% in hay, corn and dairy

Amended Final Approval



EN - (Non-Severable) Exception

ES - (Severable) Exception

Wetlands Boundaries

300 ft Buffered Wetlands

Primary - Limited Access

Federal or State Hwys

County Roads

Municipal/Local Roads

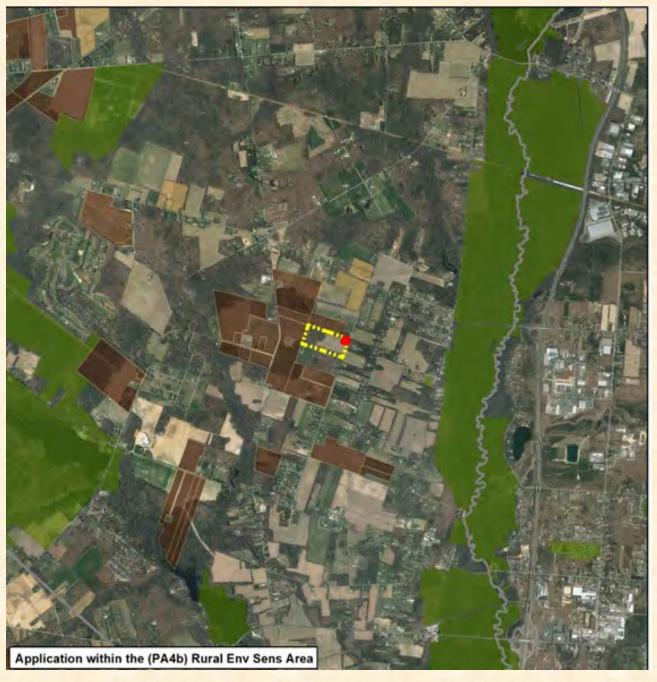
Pinelands Development Credits

Municipal, County and Non-Profit
Preserved Open Space, State Owned
Conservation Easements, & State
Owned O/S & Recreation Easements

Property In Question

JWP Properties LLC 28.2 Easement Acres Pittsgrove Twp, Salem County 1 ac nonseverable exception 62% in hay



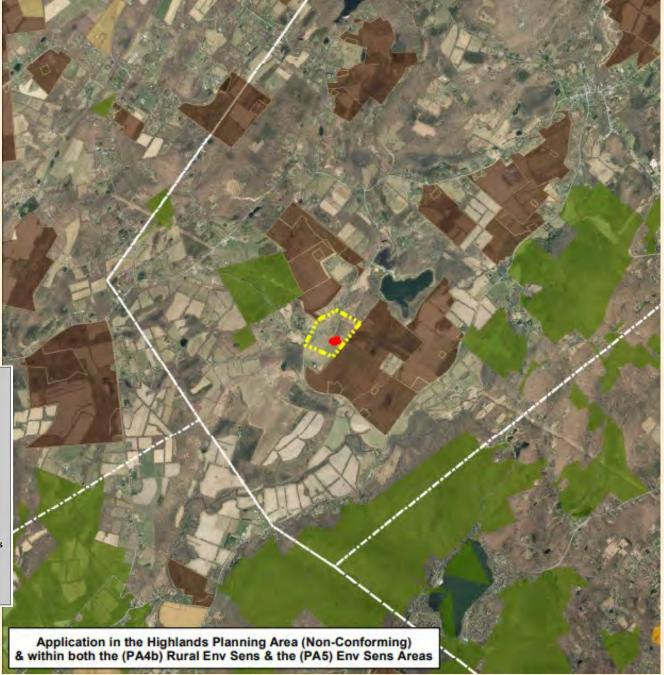


JWP Properties LLC
28.2 Easement Acres
Pittsgrove Twp, Salem County
1 ac nonseverable exception
62% in hay





George & Lorraine Gugel 47.5 Easement Acres Hope Twp, Warren County 1 ac nonseverable exception 84% in hay & pasture



Property In Question

Exceptions

Preserved Easements

Transfer Development Rights (TDR)
Preserved: Highlands,
Pinelands and Municipal

Active Applications

County Boundaries
 ✓

Municipal Boundaries

Pinelands (or Highlands) Development Credits

Municipal, County and Non-Profit Preserved Open Space, State Owned Conservation Easements, & State Owned O/S & Recreation Easements

George & Lorraine Gugel 47.5 Easement Acres Hope Twp, Warren County 1 ac nonseverable exception 84% in hay & pasture



Wetlands Boundaries

Primary - Limited Access
Federal or State Hwys

County Roads

Municipal/Local Roads

Highlands (or Pinelands) Development Credits

Municipal, County and Non-Profit
Preserved Open Space, State Owned
Conservation Easements, & State
Owned O/S & Recreation Easements

EN - (Non-Severable) Exception

Property In Question

Risk it All Farm, LLC
202.4 Net Easement Acres
Alloway, Mannington, & Quinton Twps
Salem County
1 existing single family residence
1 Residual Dwelling Site Opportunity

76% in soybeans & livestock





Risk it All Farm, LLC
202.4 Net Easement Acres
Alloway, Mannington, & Quinton Twps
Salem County
1 existing single family residence

1 Residual Dwelling Site Opportunity

76% in soybeans & livestock

