

New Jersey Department of Environmental Protection Hurricane Sandy

Community Development Block Grant Form – 1 : No Historic Properties Affected (Version 1.0)



	HPO USE ONLY
1	
RIC TION C E	

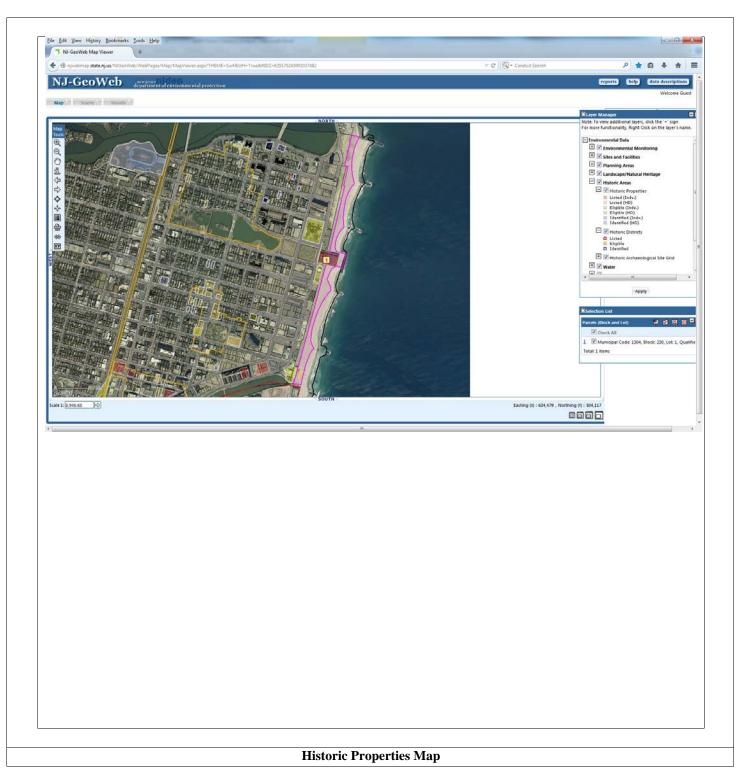
Application ID #	N	NCR38952						
Applicant Name:		City of Asbury Park						
Street Address:		Boardwalk/Ocean Avenue						
Municipality:				County				
PAMS PIN:		Asbury Park		County: Monmouth				
Latitude:		1304_4501_1.01 40.220738		Longitude: -73.99963				
Latitude.		10.220730		Longitude.	-13.77703			
Undertaking:		Rehabilitation:	Interior	Exterior	Both		Elevation	
		Reconstruction:	Within Exist	ting Footprint,	plus 2 feet	Ou	tside Existing I	Footprint
Property	Asbu	ry Park plans to enhanc	e Asbury Park's histo	oric waterfront, a n	nixed-use neight	orhood at	the center of the C	ity's urban renewal efforts,
Description:								tire boardwalk, parallel to ric Sites and Properties
								40df9d0cf2d637252660)
	or on	the NJ-GeoWeb (http://	//njwebmap.state.nj.us	s/NJGeoWeb/). Ho	wever, the Nati	onal Regis	ter listed Asbury Pa	ark Convention Hall is
	locate	ed along the boardwalk	and beach within the	proposed project	rea. No alteration	ons to any	buildings are expec	cted for this project.
There are no histo following reason(s				ect's area of p	otential effec	ets, purs	uant to 36 CF	R 800.4(d)(1) for the
Tollowing Teason(s), [CI	neck An That App	ory j					
III atania Analaita ata		Located in "C	roon Zono" (A	data madia ad bas EF	MA/IIDO to boo	1		ound historic properties)
Historic Architectu	re:	=		determined by FE	MA/HPO to nav	ve low pote	ential for above-gro	ound historic properties)
		Not 48 Years	Č					
		Lacks Integrit	y of Materials/De	esign				
		Not Within / I	n View of a Natio	onal Register o	f Historic Pla	aces Liste	ed / Eligible Hi	storic District
		Not Within / In View of a National Register of Historic Places Listed / Eligible Historic District Not a Building (per FEMA Definition)						
		Other – Lacks Distinctive Characteristics That Make It Individually Eligible for Listing on NRHP						
	L	Unit - Lacks	Distilletive Char	acteristics Tha	t Wake It IIId	iividuaii	Chigiote for L	isting on text
Archaeology:	Т	N Low Archagol	ogical Detential:					
riichaeology.		Low Archaeological Potential:						
		Located on Barrier Island						
		Substantially Conforms to the Original Footprint						
		∑ Loc	ated on Disturbed	l Soils				
		Not Located within 500 Feet of Waterways and/or Wetlands						
		□ Not	Located on Well	-drained Soils	•			
			Identified Within		norty / Listo	rio Dietr	ict	
		∑ Not	identified within	i a mistoric Fre	perty / Ilisto	iic Disu	ict	
Public Consultation	n	Federally Reco	gnized Tribes, Co	ertified Local (Governments	, Historio	c Preservation (Commissions, etc:
		TITE	TORIC PRESEI	DVATION OF	EDICE LICE	ONLV		1
			IORIC PRESEI	XVAIION OI	FICE USE	ONLI		
☐ I concur with t	his fii	nding,						
☐ I do not concur with this finding for the following reason(s):								
	. ,, 1011			(-)•				
	· <u> </u>					_		
	· <u> </u>					_		
Daniel D. Saunders								Date
Deputy State Histor	ric Pro	eservation Officer						
		<u> </u>		Т.			T	
Architecture Revie	ewer	Camilla Deiber		Archaeology	Reviewer		Katy Lamzi	k
Date Reviewed								
Dagui	rad D	la aumantation. [7]	Historic Propertie	a Man Caile	Mon DII	CCC O	ad Dropert	tr. Dhotos



New Jersey Department of Environmental Protection Hurricane Sandy Community Development Block Grant Form – 3 (Version 1.0)



Applicant ID #	NCR38952
Property Address:	Boardwalk/Ocean Avenue





New Jersey Department of Environmental Protection Hurricane Sandy Community Development Block Grant Form – 6 (Version 1.0)



Applicant ID #	NCR38952
Property Address:	Boardwalk/Ocean Avenue

Date: 6/3/2014
Direction: S
Description:

View of existing lighting along boardwalk. Asbury Park Conventional Hall in the background.



Date:	6/3/2014
Direction:	S
Description:	

View of older style and modern lighting along boardwalk.



(Reproduce sections for additional photos as needed)

Engineers Planners Surveyors Landscape Architects Environmental Scientists





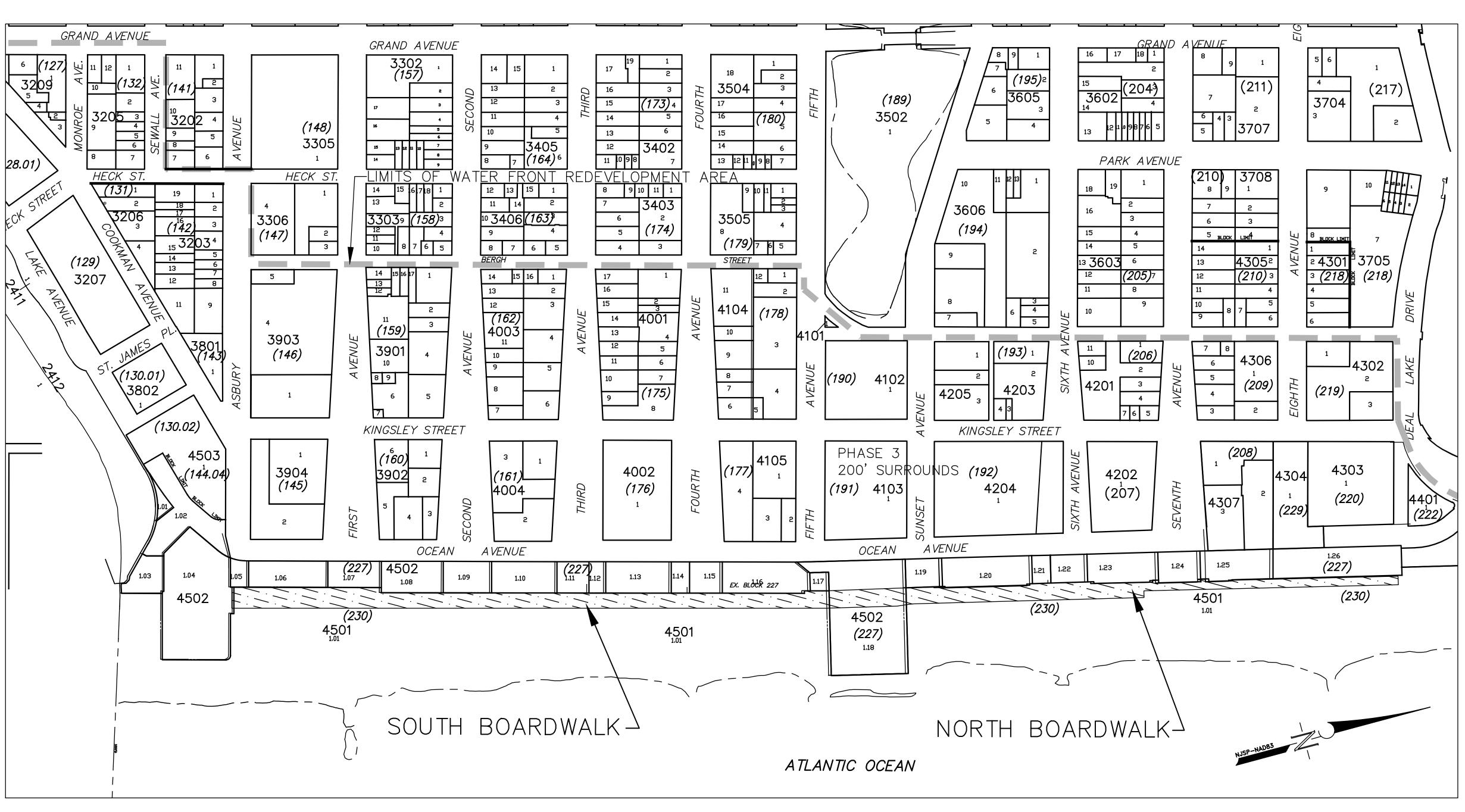





PRELIMINARY LIGHTING LAYOUT ASBURY PARK BOARDWALK

BETWEEN ASBURY AVENUE AND DEAL LAKE DRIVE

CITY OF ASBURY PARK, MONMOUTH COUNTY, NEW JERSEY





13000604A

LOCATION MAP
ASBURY PARK, NJ QUAD MAP
SCALE: 1" = 200'

INDEX OF SHEETS

Description

1. COVER SHEET

2. LIGHT LAYOUT — SOUTH

3. LIGHTING LAYOUT — NORTH

4. LIGHTING DISTRIBUTION PLAN — SOUTH

