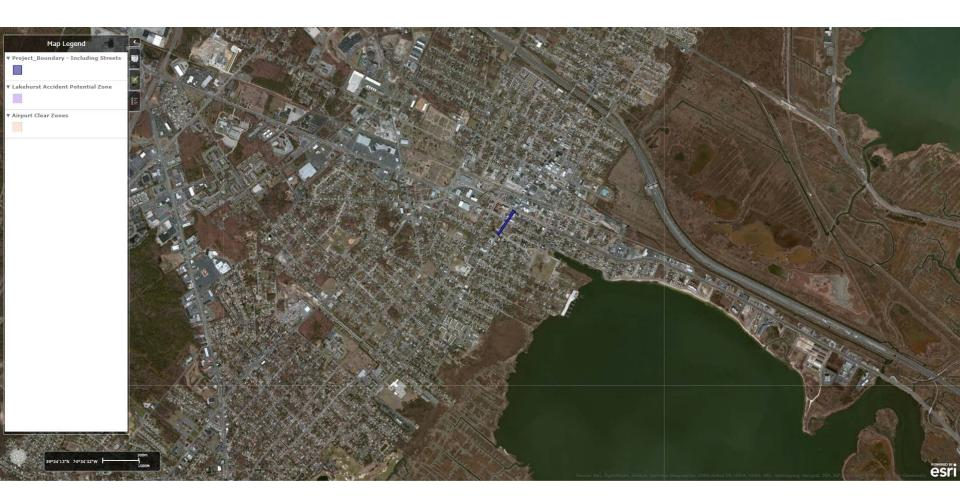
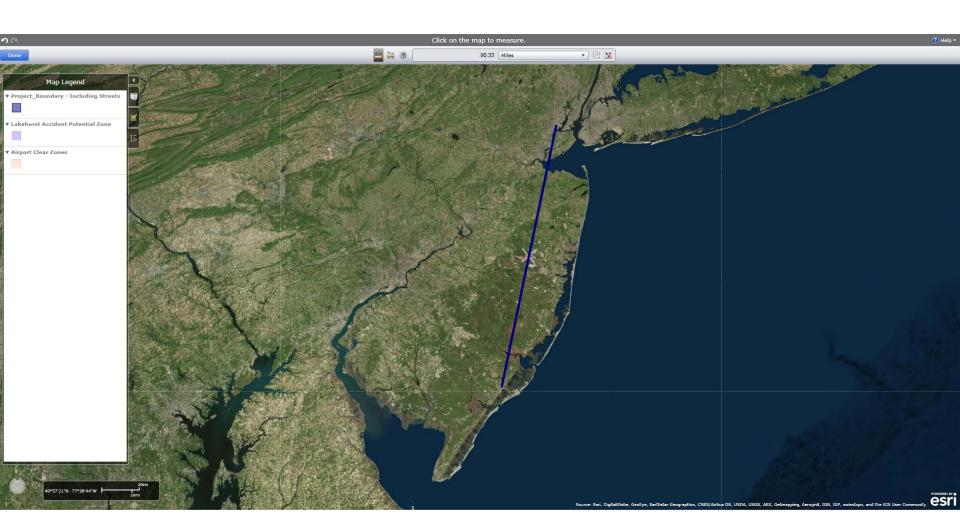
Application ID#: NCR40440 Applicant: Main Street Streetscape Improvement Plan Address: Main Street from Ansley Boulevard to US Route 40/322, Pleasantville



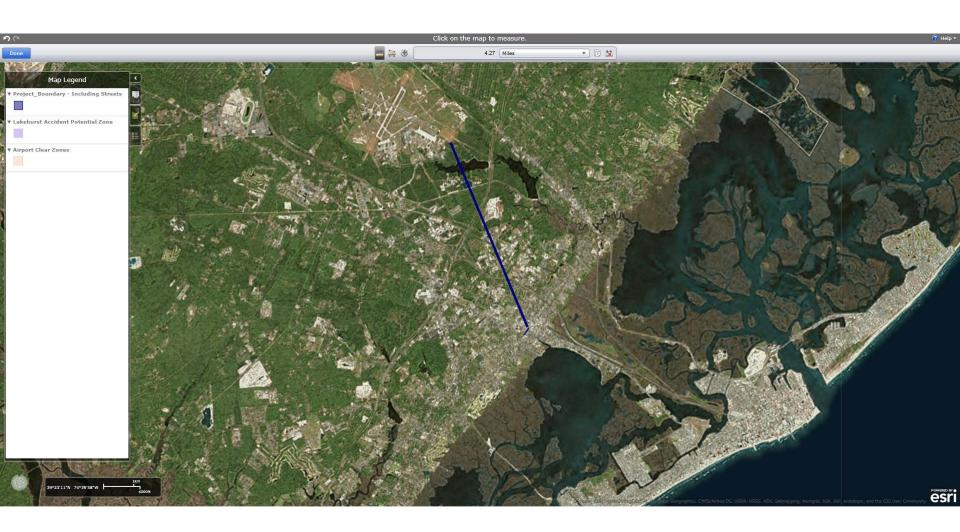
Airport Clear Zones and Accident Potential Zones Map

Application ID#: NCR40440 Applicant: Main Street Streetscape Improvement Plan Address: Main Street from Ansley Boulevard to US Route 40/322, Pleasantville

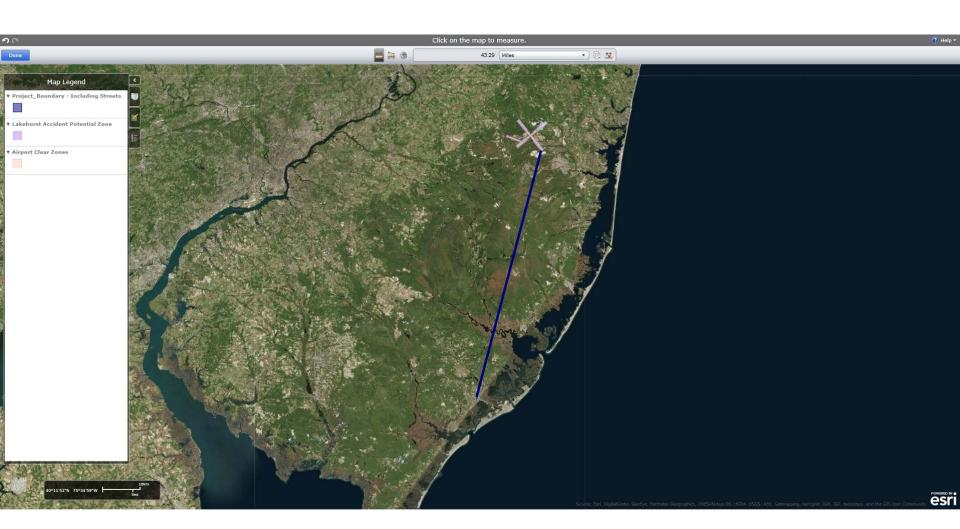


Airport Clear Zones and Accident Potential Zones Map Newark Liberty International Airport (Approximately 90 miles)

Application ID#: NCR40440 Applicant: Main Street Streetscape Improvement Plan Address: Main Street from Ansley Boulevard to US Route 40/322, Pleasantville



Airport Clear Zones and Accident Potential Zones Map Atlantic City International Airport (Approximately 4 miles)



Airport Clear Zones and Accident Potential Zones Map Lakehurst Naval Air Station (Approximately 43 miles)