

A SUMMARY OF RULES AND MANAGEMENT INFORMATION NEW JERSEY DEPARTMENT OF ENVIRONMENTAL PROTECTION - DIVISION OF FISH & WILDLIFE VOL. 14 NO. 2 January 2001

Visit our website at: www.state.nj.us/dep/fgw Conserve Wildlife License Plates Support Endangered and Nongame Species See page 26



### NJ Division of Fish & Wildlife

	ife
Telephone Directory	
	ate.nj.us/dep/fgw
Commercial Preserves & Semi-Wild Preserves	
Deer & Turkey Permit Hotline	609-292-9192
DEP ACTION LINE - 24 HOURS	609-292-7172 877-WARNDEP
Eventie & Noncomo Continuito Domoito	609-292-9591
Exotic & Nongame Captivity Permits Falconry Permit Information	908-735-8793
General Information	609-292-2965
Hunter Education	877-2HUNTNJ
Hunting, Fishing, & Duplicate Licenses	609-292-2965
Operation Game Thief	800-222-0456
Outstanding Deer Program	609-292-9450
Pheasant & Quail Stocking Information	609-984-0547
Rifle Permit Information	609-984-1400
Trout Stocking Hotline	609-633-6765
Wildlife Conservation Corps Information	609-633-3616
Wildlife Damage Control	908-735-8793
Wildlife Management Area Information	609-984-0547
Trenton Office	
501 E. State St., Station Plaza 5, 3rd Floor, PC	Box 400.
Trenton, NJ 08625-0400	,
Endangered and Nongame Species	609-292-9400
Freshwater Fisheries	609-292-1599
Land Management	609-984-0547
Law Enforcement	609-292-9430
Marine Fisheries	609-292-2083
Wildlife Education	609-292-9450
Wildlife Management	609-292-6685
Northern Region Office	
26 Route 173 W., Hampton, NJ 08827	
Law Enforcement (Bergen, Essex, Hudson, Hu	interdon,
Morris, Passaic, Somerset, Sussex, Union, and	
Warren Counties)	908-735-8240
Endangered and Nongame Species	908-735-8975
Hunter Education	877-2HUNTNJ
Wildlife Damage Control	908-735-8793
Wildlife Management	908-735-7040
Land Management	973-383-0918
Pequest Trout Hatchery and Natural Resource	Education Center
605 Pequest Rd., Oxford, NJ 07863	
	908-637-4125
Freshwater Fisheries Lab	908-637-4125
Freshwater Fisheries Lab PO Box 394, Lebanon, NJ 08833	908-637-4125 908-236-2118
PO Box 394, Lebanon, NJ 08833	
PO Box 394, Lebanon, NJ 08833 Central Region Office	908-236-2118
PO Box 394, Lebanon, NJ 08833 Central Region Office 386 Clarksburg-Robbinsville Rd., Robbinsville	908-236-2118 e, NJ 08691
PO Box 394, Lebanon, NJ 08833 Central Region Office 386 Clarksburg-Robbinsville Rd., Robbinsville Law Enforcement (Burlington, Mercer, Middle	908-236-2118 e, NJ 08691 esex,
PO Box 394, Lebanon, NJ 08833 Central Region Office 386 Clarksburg-Robbinsville Rd., Robbinsville Law Enforcement (Burlington, Mercer, Middle Monmouth, and Ocean Counties)	908-236-2118 e, NJ 08691 ssex, 609-259-2120
PO Box 394, Lebanon, NJ 08833 Central Region Office 386 Clarksburg-Robbinsville Rd., Robbinsville Law Enforcement (Burlington, Mercer, Middle Monmouth, and Ocean Counties) Hunter Education	908-236-2118 e, NJ 08691 esex,
PO Box 394, Lebanon, NJ 08833 Central Region Office 386 Clarksburg-Robbinsville Rd., Robbinsville Law Enforcement (Burlington, Mercer, Middle Monmouth, and Ocean Counties) Hunter Education Land Management	908-236-2118 2, NJ 08691 25ex, 609-259-2120 877-2HUNTNJ
PO Box 394, Lebanon, NJ 08833 Central Region Office 386 Clarksburg-Robbinsville Rd., Robbinsville Law Enforcement (Burlington, Mercer, Middle Monmouth, and Ocean Counties) Hunter Education Land Management Wildlife Damage Control	908-236-2118 2, NJ 08691 2582, 609-259-2120 877-2HUNTNJ 609-259-2132
PO Box 394, Lebanon, NJ 08833 Central Region Office 386 Clarksburg-Robbinsville Rd., Robbinsville Law Enforcement (Burlington, Mercer, Middle Monmouth, and Ocean Counties) Hunter Education Land Management Wildlife Damage Control Southern Region Office	908-236-2118 2, NJ 08691 2582, 609-259-2120 877-2HUNTNJ 609-259-2132
PO Box 394, Lebanon, NJ 08833 Central Region Office 386 Clarksburg-Robbinsville Rd., Robbinsville Law Enforcement (Burlington, Mercer, Middle Monmouth, and Ocean Counties) Hunter Education Land Management Wildlife Damage Control Southern Region Office 220 Blue Anchor Rd., Sicklerville, NJ 08081	908-236-2118 e, NJ 08691 esex, 609-259-2120 877-2HUNTNJ 609-259-2132 609-259-7955
PO Box 394, Lebanon, NJ 08833 Central Region Office 386 Clarksburg-Robbinsville Rd., Robbinsville Law Enforcement (Burlington, Mercer, Middle Monmouth, and Ocean Counties) Hunter Education Land Management Wildlife Damage Control Southern Region Office 220 Blue Anchor Rd., Sicklerville, NJ 08081 Information	908-236-2118 2, NJ 08691 28ex, 609-259-2120 877-2HUNTNJ 609-259-2132 609-259-7955 856-629-0090
PO Box 394, Lebanon, NJ 08833 Central Region Office 386 Clarksburg-Robbinsville Rd., Robbinsville Law Enforcement (Burlington, Mercer, Middle Monmouth, and Ocean Counties) Hunter Education Land Management Wildlife Damage Control Southern Region Office 220 Blue Anchor Rd., Sicklerville, NJ 08081 Information Law Enforcement (Atlantic, Camden, Cape Mathematica)	908-236-2118 2, NJ 08691 28ex, 609-259-2120 877-2HUNTNJ 609-259-2132 609-259-7955 856-629-0090 ay,
PO Box 394, Lebanon, NJ 08833 Central Region Office 386 Clarksburg-Robbinsville Rd., Robbinsville Law Enforcement (Burlington, Mercer, Middle Monmouth, and Ocean Counties) Hunter Education Land Management Wildlife Damage Control Southern Region Office 220 Blue Anchor Rd., Sicklerville, NJ 08081 Information Law Enforcement (Atlantic, Camden, Cape Mc Cumberland, Gloucester, and Salem Counties)	908-236-2118 2, NJ 08691 SSEX, 609-259-2120 877-2HUNTNJ 609-259-2132 609-259-7955 856-629-0090 ay, 856-629-00555
PO Box 394, Lebanon, NJ 08833 Central Region Office 386 Clarksburg-Robbinsville Rd., Robbinsville Law Enforcement (Burlington, Mercer, Middle Monmouth, and Ocean Counties) Hunter Education Land Management Wildlife Damage Control Southern Region Office 220 Blue Anchor Rd., Sicklerville, NJ 08081 Information Law Enforcement (Atlantic, Camden, Cape M: Cumberland, Gloucester, and Salem Counties) Hunter Education	908-236-2118 2, NJ 08691 (Sex, 609-259-2120 877-2HUNTNJ 609-259-2132 609-259-7955 856-629-0090 ay, 856-629-0055 877-2HUNTNJ
PO Box 394, Lebanon, NJ 08833 Central Region Office 386 Clarksburg-Robbinsville Rd., Robbinsville Law Enforcement (Burlington, Mercer, Middle Monmouth, and Ocean Counties) Hunter Education Land Management Wildlife Damage Control Southern Region Office 220 Blue Anchor Rd., Sicklerville, NJ 08081 Information Law Enforcement (Atlantic, Camden, Cape Mc Cumberland, Gloucester, and Salem Counties) Hunter Education Land Management	908-236-2118 2, NJ 08691 2802, 609-259-2120 877-2HUNTNJ 609-259-2132 609-259-7955 856-629-0090 ay, 856-629-0090 877-2HUNTNJ 856-629-5006
PO Box 394, Lebanon, NJ 08833 Central Region Office 386 Clarksburg-Robbinsville Rd., Robbinsville Law Enforcement (Burlington, Mercer, Middle Monmouth, and Ocean Counties) Hunter Education Land Management Wildlife Damage Control Southern Region Office 220 Blue Anchor Rd., Sicklerville, NJ 08081 Information Law Enforcement (Atlantic, Camden, Cape Mc Cumberland, Gloucester, and Salem Counties) Hunter Education Land Management Freshwater Fisheries	908-236-2118 2, NJ 08691 28ex, 609-259-2120 877-2HUNTNJ 609-259-2132 609-259-7955 856-629-0090 ay, 856-629-0090 856-629-0006 856-629-5006 856-629-5006
PO Box 394, Lebanon, NJ 08833 Central Region Office 386 Clarksburg-Robbinsville Rd., Robbinsville Law Enforcement (Burlington, Mercer, Middle Monmouth, and Ocean Counties) Hunter Education Land Management Wildlife Damage Control Southern Region Office 220 Blue Anchor Rd., Sicklerville, NJ 08081 Information Law Enforcement (Atlantic, Camden, Cape Mc Cumberland, Gloucester, and Salem Counties) Hunter Education Land Management	908-236-2118 2, NJ 08691 2802, 609-259-2120 877-2HUNTNJ 609-259-2132 609-259-7955 856-629-0090 ay, 856-629-0090 877-2HUNTNJ 856-629-5006
PO Box 394, Lebanon, NJ 08833 Central Region Office 386 Clarksburg-Robbinsville Rd., Robbinsville Law Enforcement (Burlington, Mercer, Middle Monmouth, and Ocean Counties) Hunter Education Land Management Wildlife Damage Control Southern Region Office 220 Blue Anchor Rd., Sicklerville, NJ 08081 Information Law Enforcement (Atlantic, Camden, Cape Mc Cumberland, Gloucester, and Salem Counties) Hunter Education Land Management Freshwater Fisheries Wildlife Damage Control Wildlife Education	908-236-2118 2, NJ 08691 SSEX, 609-259-2120 877-2HUNTNJ 609-259-2132 609-259-7955 856-629-0900 ay, 856-629-09505 877-2HUNTNJ 856-629-5006 856-629-4950 856-629-7224
PO Box 394, Lebanon, NJ 08833 Central Region Office 386 Clarksburg-Robbinsville Rd., Robbinsville Law Enforcement (Burlington, Mercer, Middle Monmouth, and Ocean Counties) Hunter Education Land Management Wildlife Damage Control Southern Region Office 220 Blue Anchor Rd., Sicklerville, NJ 08081 Information Law Enforcement (Atlantic, Camden, Cape M. Cumberland, Gloucester, and Salem Counties) Hunter Education Land Management Freshwater Fisheries Wildlife Damage Control Wildlife Education Nacote Creek Research Station	908-236-2118 2, NJ 08691 SSEX, 609-259-2120 877-2HUNTNJ 609-259-2132 609-259-7955 856-629-0900 ay, 856-629-09505 877-2HUNTNJ 856-629-5006 856-629-4950 856-629-7224
PO Box 394, Lebanon, NJ 08833 Central Region Office 386 Clarksburg-Robbinsville Rd., Robbinsville Law Enforcement (Burlington, Mercer, Middle Monmouth, and Ocean Counties) Hunter Education Land Management Wildlife Damage Control Southern Region Office 220 Blue Anchor Rd., Sicklerville, NJ 08081 Information Law Enforcement (Atlantic, Camden, Cape M: Cumberland, Gloucester, and Salem Counties) Hunter Education Land Management Freshwater Fisheries Wildlife Damage Control Wildlife Education Nacote Creek Research Station PO Box 418, Port Republic, NJ 08241	908-236-2118 2, NJ 08691 2802, 609-259-2120 877-2HUNTNJ 609-259-2132 609-259-7955 856-629-0090 ay, 856-629-0090 856-629-5006 856-629-5006 856-629-4950 856-629-7224 856-629-7214
PO Box 394, Lebanon, NJ 08833 Central Region Office 386 Clarksburg-Robbinsville Rd., Robbinsville Law Enforcement (Burlington, Mercer, Middle Monmouth, and Ocean Counties) Hunter Education Land Management Wildlife Damage Control Southern Region Office 220 Blue Anchor Rd., Sicklerville, NJ 08081 Information Law Enforcement (Atlantic, Camden, Cape M. Cumberland, Gloucester, and Salem Counties) Hunter Education Land Management Freshwater Fisheries Wildlife Damage Control Wildlife Damage Control Wildlife Education Nacote Creek Research Station PO Box 418, Port Republic, NJ 08241 Marine Law Enforcement	908-236-2118 2, NJ 08691 28ex, 609-259-2120 877-2HUNTNJ 609-259-2132 609-259-7955 856-629-0090 ay, 856-629-0090 856-629-0090 856-629-5006 856-629-7224 856-629-7214 609-748-2050
PO Box 394, Lebanon, NJ 08833 Central Region Office 386 Clarksburg-Robbinsville Rd., Robbinsville Law Enforcement (Burlington, Mercer, Middle Monmouth, and Ocean Counties) Hunter Education Land Management Wildlife Damage Control Southern Region Office 220 Blue Anchor Rd., Sicklerville, NJ 08081 Information Law Enforcement (Atlantic, Camden, Cape Mc Cumberland, Gloucester, and Salem Counties) Hunter Education Land Management Freshwater Fisheries Wildlife Damage Control Wildlife Education PO Box 418, Port Republic, NJ 08241 Marine Law Enforcement Marine Fisheries	908-236-2118 2, NJ 08691 28ex, 609-259-2120 877-2HUNTNJ 609-259-2132 609-259-7955 856-629-0090 ay, 856-629-0090 856-629-006 856-629-5006 856-629-7224 856-629-7224 856-629-7214
PO Box 394, Lebanon, NJ 08833 Central Region Office 386 Clarksburg-Robbinsville Rd., Robbinsville Law Enforcement (Burlington, Mercer, Middle Monmouth, and Ocean Counties) Hunter Education Land Management Wildlife Damage Control Southern Region Office 220 Blue Anchor Rd., Sicklerville, NJ 08081 Information Law Enforcement (Atlantic, Camden, Cape Mc Cumberland, Gloucester, and Salem Counties) Hunter Education Land Management Freshwater Fisheries Wildlife Damage Control Wildlife Education Nacote Creek Research Station PO Box 418, Port Republic, NJ 08241 Marine Law Enforcement Marine Fisheries Shellfisheries	908-236-2118 2, NJ 08691 SSEX, 609-259-2120 877-2HUNTNJ 609-259-2132 609-259-2132 609-259-7955 856-629-0900 ay, 856-629-0900 856-629-0506 856-629-7224 856-629-7214 609-748-2050 609-748-2020 609-748-2020 609-748-2040
PO Box 394, Lebanon, NJ 08833 Central Region Office 386 Clarksburg-Robbinsville Rd., Robbinsville Law Enforcement (Burlington, Mercer, Middle Monmouth, and Ocean Counties) Hunter Education Land Management Wildlife Damage Control Southern Region Office 220 Blue Anchor Rd., Sicklerville, NJ 08081 Information Law Enforcement (Atlantic, Camden, Cape M. Cumberland, Gloucester, and Salem Counties) Hunter Education Land Management Freshwater Fisheries Wildlife Damage Control Wildlife Education Nacote Creek Research Station PO Box 418, Port Republic, NJ 08241 Marine Law Enforcement Marine Fisheries Marine Education	908-236-2118 2, NJ 08691 Seex, 609-259-2120 877-2HUNTNJ 609-259-2132 609-259-2132 609-259-7955 856-629-0090 ay, 856-629-0090 856-629-5006 856-629-5006 856-629-7224 856-629-7214 609-748-2050 609-748-2050 609-748-2031
PO Box 394, Lebanon, NJ 08833 Central Region Office 386 Clarksburg-Robbinsville Rd., Robbinsville Law Enforcement (Burlington, Mercer, Middle Monmouth, and Ocean Counties) Hunter Education Land Management Wildlife Damage Control Southern Region Office 200 Blue Anchor Rd., Sicklerville, NJ 08081 Information Law Enforcement (Atlantic, Camden, Cape M. Cumberland, Gloucester, and Salem Counties) Hunter Education Land Management Freshwater Fisheries Wildlife Education Nacote Creek Research Station PO Box 418, Port Republic, NJ 08241 Marine Law Enforcement Marine Fisheries Marine Education Wildlife Management	908-236-2118 2, NJ 08691 SSEX, 609-259-2120 877-2HUNTNJ 609-259-2132 609-259-2132 609-259-7955 856-629-0900 ay, 856-629-0900 856-629-0506 856-629-7224 856-629-7214 609-748-2050 609-748-2020 609-748-2020 609-748-2040
PO Box 394, Lebanon, NJ 08833 Central Region Office 386 Clarksburg-Robbinsville Rd., Robbinsville Law Enforcement (Burlington, Mercer, Middle Monmouth, and Ocean Counties) Hunter Education Land Management Wildlife Damage Control Southern Region Office 220 Blue Anchor Rd., Sicklerville, NJ 08081 Information Law Enforcement (Atlantic, Camden, Cape M: Cumberland, Gloucester, and Salem Counties) Hunter Education Land Management Freshwater Fisheries Wildlife Damage Control Wildlife Damage Control Wildlife Damage Control Wildlife Education PO Box 418, Port Republic, NJ 08241 Marine Law Enforcement Marine Fisheries Shellfisheries Marine Education Wildlife Management Bivalve Shellfish Office	908-236-2118 2, NJ 08691 28ex, 609-259-2120 877-2HUNTNJ 609-259-2132 609-259-7955 856-629-0090 ay, 856-629-0090 856-629-0090 856-629-4950 856-629-7224 856-629-7224 856-629-7214 609-748-2050 609-748-2050 609-748-2040 609-748-2063
PO Box 394, Lebanon, NJ 08833 Central Region Office 386 Clarksburg-Robbinsville Rd., Robbinsville Law Enforcement (Burlington, Mercer, Middle Monmouth, and Ocean Counties) Hunter Education Land Management Wildlife Damage Control Southern Region Office 220 Blue Anchor Rd., Sicklerville, NJ 08081 Information Law Enforcement (Atlantic, Camden, Cape M. Cumberland, Gloucester, and Salem Counties) Hunter Education Land Management Freshwater Fisheries Wildlife Education Nacote Creek Research Station PO Box 418, Port Republic, NJ 08241 Marine Law Enforcement Marine Fisheries Marine Education Wildlife Management	908-236-2118 2, NJ 08691 Seex, 609-259-2120 877-2HUNTNJ 609-259-2132 609-259-2132 609-259-7955 856-629-0090 ay, 856-629-0090 856-629-5006 856-629-5006 856-629-7224 856-629-7214 609-748-2050 609-748-2050 609-748-2031

## Where to Write Us

New Jersey Division of Fish & Wildlife P.O. Box 400 Trenton, NJ 08625-0400 Internet: www.state.nj.us/dep/fgw





by Bob McDowell

Freshwater fishing has never been better in New Jersey. That's a pretty bold statement but it is supported by facts.

Fact - New Jersey anglers have caught 15 state record fish in the last ten years. Many of those state records are impressive fish for any state in the country. Consider the 42 lb. 13 oz. muskellunge caught in 1997 or the 13 lb. 9 oz. walleye caught in 1993 or the 16 lb. 4 oz. hybrid striped bass caught in 1999. If state record fish are a barometer of fishery conditions and fishing opportunity, freshwater fishermen have many good reasons to be proud and excited about fishing in New Jersey. See page 41 for a complete listing of state record freshwater fish.

Fact - Fisheries for five of those state record fish species did not exist in New Jersev fifteen years ago. The Division of Fish and Wildlife has recently established viable New Jersey fisheries for muskellunge, walleyes, hybrid striped bass, lake trout, and northern pike. At no time in New Jersey's history has there been a greater variety of game fish available to New Jersey anglers.

Fact - The division annually places over one million fish in New Jersey's waterways. The state of the art Pequest Trout Hatchery each year produces over 600,000 trout between 10 and 21 inches which are stocked in the spring, fall and beginning in 2000, in the winter. The number, size and the health of the trout stocked today have never been better. In addition to the trout raised at Pequest, the division has developed and expanded warmwater and coolwater fish production at the Hackettstown Hatchery which now annually raises and stocks over 500,000 bass, bluegill, catfish, crappie, lake trout, muskellunge, pike and walleye.

Fact - The number of lakes, ponds and streams made accessible to the public through open space acquisition and easements has never been greater. There are over 400 lakes and ponds and hundreds of miles of rivers and streams open

continued on page 3

	10
	Regulations ation write:
PO Box 403, Trent or contact your local DI number Hull numbers a	lotor Vehicles on, NJ 08625-0403 MV office for a boat "NJ" re issued by State Police inspection.
State Police Troop "F" Marine Law Enforcemen Bivalve North Wildwood Atlantic City Burlington Ocean Point Pleasant Monmouth Cty. Det. Lake Hopatcong Newark Bay	t Stations 609-785-1330 609-522-0393 609-441-3586 609-387-1221 609-296-5807 732-899-5050 732-842-5171 973-663-3400 973-578-8173
· ·	

# **New Jersey** Fish & Wildlife Digest

Published by the NJ Fish and Wildlife P.O. Box 400, Trenton, NJ 08625-0400 www.state.nj.us/dep/fgw

State of New Jersey Christine Todd Whitman, Governor

**Department of Environmental Protection** Robert C. Shinn, Jr., Commissioner

#### Division of Fish and Wildlife

Robert McDowell, Director David Chanda, Assistant Director Martin McHugh, Assistant Director Rob Winkel, Chief, Law Enforcement Jim Sciascia, Chief, Wildlife Education Bob Soldwedel, Chief, Freshwater Fisheries Cindy Kuenstner, Editor

The Division of Fish and Wildlife is a professional, environmental organization dedicated to the protection, management and wise use of the state's fish and wildlife resources

The Digest is available at license agents and Division offices. Articles and information may be reprinted with permission. Subscriptions are not available.

Partial Funding for the Digest is provided by the Federal Aid in Sportfish Restoration Program.

#### New Jersey Fish & Wildlife Councils

Fish and Game Council John W. Bradway, Sr., Chair, Salem Richard Culp, Oak Ridge W. Scott Ellis, Trenton Fred Hough, Augusta George Howard, Pittstown Jane Morton Galetto, Millville Elwood Knight, Mount Laurel Bill Martin, Flemington Madelyn Picone, Cedar Knolls Jack Shrier, Mendham Robert Von Suskil, Vineland

#### Endangered and Nongame Species Council

Advisory Committee Jane Mortin Galletto, Chair, Millville Dr. James Applegate, Cranbury Dr. Joanna Burger, Somerset Mike Catania, Chester Dr. Emile DeVito, Far Hills Rich Kane, Bernardsville Janet Larson, Toms River Rick Lathrop, Bound Brook Dr. Dale Schweitzer, Port Norris James Shissias, Titusville Clay Sutton, Cape May Court House

#### Marine Fisheries Council

Gilbert Ewing, Jr., Chair, Cape May Dr. Robert B. Abel, Shrewsbury William Barnish, Brigantine Erling Berg, Cape May David Botwinick, Pennington John Cole, Pt. Pleasant Beach Gary Dickerson, Brick Dr. Patrick Donnelly, Brielle Edward Goldman, Absecon Richard Malinowski, Salem Frances Puskas, Barnegat Light

Atlantic Coast Shellfish Council William Barnish, Chair, Brigantine Everett Giberson, Manahawkin Walter Hughes, Atlantic Highlands Daniel L. Loper, Erma Stephen Potter, New Gretna

Delaware Bay Shellfish Council Richard Malinowski, Chair, Salem Scott Bailey, Millville Stephen Fleetwood, Port Norris Nancy Sittineri, Cape May Court House to the public for fishing. Under the governor's million acre acquisition initiative, new public land with water access is continuously being recommended by the division and purchased by Green Acres. Also, the number of public boat launches has never been greater. The Division has purchased private ramps, built ramps on public land and is actively working with municipalities to develop and operate boat ramps throughout the state.

The progressive management of our state's freshwater fisheries and the hard work of providing public access to the fisheries resource gives New Jersey anglers unprecedented fishing opportunities today. The new facilities at the Hackettstown Hatchery (pictured on the cover of this issue) promise to make fishing even better in New Jersey in the near future. Warmwater and coolwater fish that were previously raised in small indoor tanks and outside ponds are now raised in large modern tanks inside a newly constructed state-of-the-art aquaculture building. The high-tech building has a complex system of pumps, filters, heat exchangers and a water temperature control system. (See the feature article about the new hatchery facility in this issue.)

The new aquaculture building at Hackettstown allows the division to raise fish that are healthier and larger in the same amount of time it took using the old facilities. For example, tigermuskies raised at Hackettstown in 1999 were 8 inches when stocked. The tigers raised in the new building this year were 37% percent larger (11 inches) when they were stocked. Stocking larger fish means more fish in the future for Garden State anglers because the size at stocking is a key factor in how many fish will survive and mature into adults.

For a small state we are truly fortunate to have the aquatic diversity and abundance of fishable water bodies that we have in New Jersey. Also, for a small state our fishery is incredibly diverse and improving in quality each year. Take some time with a friend or a family member and explore the fishing possibilities New Jersey has to offer. I am confident you will be pleased with what you find.



#### Mission

To protect and manage the state's fish and wildlife to maximize their long-term biological, recreational and economic values for all New Jerseyans.

Goals

- 1. To maintain New Jersey's rich variety of fish and wildlife species at stable, healthy levels and to protect and enhance the many habitats on which they depend.
- 2. To educate New Jerseyans on the values and needs of our fish and wildlife and to foster a positive human/wildlife co-existence.
- 3. To maximize the recreational and commercial uses of New Jersey's fish and wildlife for both present and future generations.

License Information & fees
(Licenses are valid from purchase to Dec. 31 of each year)
Resident Fishing22.50
Sr. Resident Fishing (Ages 65-69 yrs.)12.50
Resident Trout Stamp10.50
Non-resident Fishing
Non-resident Trout Stamp20.00
Non-resident 2 -Day Fishing9.00
Non-resident or Vacation Fishing (7-day)19.50
All-Around Sportsman (includes resident fishing,
firearm hunting and bow/arrow hunting licenses)72.25
Canadian residents please note funds are in U.S. dollars.

#### Permits for Freshwater Fisheries

Water Lowering			
Fish Stocking			
Baitfish Collecting	\$2.00	Lebanon Fisheries	908/236-2118
Triploid Grass Carp		Lab	
Fish Tagging			
Turtle & Frog Collecting	\$2.00	Trenton Office	609/292-1599
Eel Weirs			
Scientific Collecting	\$22.00	Trenton Office	609/292-1599

## This *DIGEST* is available in enlarged format for the visually impaired. Write to: New Jersey Division of Fish & Wildlife, Digest Editor • PO Box 400 • Trenton, NJ 08625-0400

### **Table of Contents**

Art and Writing Contest24
Articles and Features
• New Aquaculture Building Up and Running7
Winter Trout Stocked Lake Programs20
• New Jersey's Wild Brookies- Are They the
Genuine Article?
• Improvements to our Channel Catfish
Stocking Program
Round Valley Reservoir Trout Study32
New Acquisitions Provide More Access
For Anglers
• Species Spotlight: The Gizzard Shad35
• Sea Run Brown Trout
Governor's Surf Fishing Tournament
Skillful Angler Awards Program44

Boundary Waters	
Changes, Highlights in the 2001 Freshy	water
Fishing Regulations	6
Fishing Access Sites for People with	
Disabilities	42
Freshwater Fish Illustrations	25
Hatchery Reports	
Hackettstown Hatchery	29
Pequest Trout Hatchery	33
Health Advisory	30
Hook a Winner Program	32
Hotline, Fishing	26
License Fees	3,8
License Line, Freshwater Boundary	16
Permits, Fishing	

#### Regulations

• Baitfish	9,10,15
• Exceptions to Statewide Regulations	18
• General	8
• Reservoirs, Fishing by Permit Only	19
• Trout	10,12,13,17
Warmwater/Coolwater	14,15,17
Wildlife Management Areas	40
Skillful Angler Application	45
Sportfish Restoration Program	11
Record Fish of New Jersey	41
Waterfowl Stamp & Print	27
Winter Trout Stocked Lakes	20

### Highlights of the Changes in 2001 Freshwater Fishing Regulations By Robert Soldwedel, *Chief, Bureau of Freshwater Fisheries*

Hopefully you already know about, and are taking advantage of our new winter trout stocking program. Although most anglers look to April for the opening day of trout season, the actual opening is January 1. You've got almost three months of trout fishing before we close the lakes and streams down for re-stocking beginning March 19, 2001. The traditionally recognized "Opening Day" of trout season will be April 7th and — please pay attention here — April 7th is the *first* Saturday in April, not the second. If you wait for the usual second Saturday opener, you'll be a week late and a couple of limits of trout short.

If you live in Hunterdon County, don't have a heart attack, we're still going to be stocking **Everittstown Brook and Frenchtown Brook** with the same number of trout at the same locations, except now we're stocking them under the name of **Nishisakawick Creek**. That's the name you'll find on all the county road maps. Over the years, we've tried to update all the names and locations on our stocking lists to avoid confusion, while (of course) creating some temporary confusion in the process.

Every waterbody that was stocked with trout last year will be stocked again this year. We've been doing a lot better lately in avoiding stream closures. By "we" I mean you and I as anglers and not "we" as a government agency, because it was the trash and the behavior of individuals that caused us the problem. I'm glad to see that we've cleaned up our act. Keep up the good work, and remember, we're always being watched by people just looking for an excuse to shut us down.

We're adding two new waters to the stocking list this year: **Scarlet Oak Pond in Mahwah, Bergen County** and **Riverview Beach Pond in Pennsville Township**, **Salem County**. Now I know the traditional trout fishermen prefer streams, but the fact is we've exhausted the possibilities in that area. Scarlet Oak Pond could develop into something special, as it appears to be able to support trout year 'round. And there is not another trout stocked water within 20 miles of Riverview Beach Pond, so this brings something new to that "neck of the woods". Only one word of advice for you folks down that way... "ENJOY.

Anglers up around **Pompton Lake** will also get some added enjoyment this year as we leave the lake **open for bass and pike fishing during the pre-season trout stocking closure**. Just make sure any trout you catch get back into the lake with as little harm as possible. These "openings" have been our trend in recent years. Although we don't want to eliminate "Opening Day," because it creates anticipation and gives everyone a date to "point to". We do want to provide maximum angling opportunities.

We are trying to rebuild **Round Valley Reservoir's trout population** from the bottom up and have had a great assist from the Round Valley Trout Association. (Fella's, we really appreciate your support; the moral support at public meetings in particular.) One of the ways we'll **rebuild the trout population is by encouraging a greater harvest of lake trout** to relieve the pressure on the reservoir's herring population. The result should be better growth from the remaining trout population and Round Valley Trout Association's Kamloops rainbows.

The size limits for muskellunge and tiger muskies in Lake Hopatcong and Monksville Reservoir will be increased to 36 inches (40 inches in Echo Lake Reservoir) with the daily bag limit reduced to one at all three locations. This is in response to anglers' requests, and we're glad to oblige - especially at Echo Lake which we use as a "broodstock" lake for our hatchery program.

Size limits for striped bass have been revised to comply with the Atlantic States Marine Fisheries Commission's striped bass plan. You will now be allowed to keep one striped bass greater than or equal to 24" but less than 28" and only one 28 inches or greater (previous limit was two over 28 inches). Compliance with another Atlantic States Marine Fisheries Commission directive requires any American eel intended as bait must be at least six inches in length. Take note of Pennsylvania's Delaware River eight inch maximum size for American eels used as bait.

The division is always interested to learn what the average angler thinks about our regulation changes. The last survey we conducted (1992) found that 70% of you felt that the regulations were fine. Fifteen percent thought they were too strict and 15% thought they were too liberal. That is pretty close to a mandate to "stand still". I'd prefer to hear from people that are irate over a change we've proposed, since they have a passion for the sport, rather than someone who just says, "to heck with it" and no longer goes fishing.

With the continual decline in license sales, in New Jersey and nationwide, one


has to wonder how we can improve the situation. Is it something we can fix with new regulations or stocking programs or is it something beyond our control like the economy, lack of spare time, etc? Remember, these are your programs as much as they are ours. We can't satisfy everybody every time, but the majority doesn't always have to rule in every case. We love feedback; it helps us to do a better job for you.



#### Spring / Fall / Winter Division Trout Stocking— 609-633-6765

The computerized message is available 24 hours per day, 7 days a week seasonally. Shad Run—610-954-0577 or 610-954-0578

In April, the Delaware River Shad Fishermen's Association provides a message on the shad run in the Delaware 24 hours per day, 7 days a week. Information on river conditions and the status of the shad run is offered. Call in late evening or early morning to avoid a busy signal.



### New Aquaculture Building Up and Running By Bob Olsen, Superintendent

The Charles O. Hayford State Fish Hatchery, commonly referred to as the Hackettstown Hatchery, has undergone a facelift over the past year. New Jersey Division of Fish and Wildlife has developed a new state-of-the-art intensive fish culture facility and it is not just another pretty face. It consists of a 12,500 square foot pre-engineered building constructed for one purpose only: to enhance the warmwater fisheries programs throughout New Jersey.

The Hackettstown Hatchery is one of the oldest hatcheries in the country, dating back to 1912. For over seventy years it served as the only state hatchery in New Jersey. In 1983 our Pequest Trout Hatchery began producing all of the brook. brown and rainbow trout. This new trout hatchery was a major turning point for New Jersey's freshwater fisheries, improving the trout fisheries while enabling the Hackettstown Hatchery to dedicate its efforts to the culture of warmwater fish.

Over the next seventeen years, the Hackettstown Hatchery underwent various upgrades to improve both the intensive (indoor) and extensive (outdoor) production of warmwater fish. By comparison, in 1986 the hatchery raised 50,860 warmwater fish (5,209 pounds) consisting of eight different species of fish, while in 1999 the hatchery produced 1,625,250 fish (10,292 pounds) made up of thirteen different species. This past year, with the inclusion of the new intensive system, **the hatchery produced**  2,956,352 fish weighing 18,372 pounds (see summation table on page 29). This represents a 78% increase in pounds of fish produced in just one year!

The main objective of this new system is not so much to raise an increased number of fish, but to raise fingerling fish to a larger size before being stocked. This increases fingerling survivability in the



wild and ultimately improves the warmwater fishing throughout the state. Our new system is designed with the versatility to comply with changing management strategies and to handle future fisheries requirements.

The division's new aquaculture facility was funded through Green Acres bond monies. It consists of ten 5 foot circular tanks, eight 3 foot by 20 foot rectangular tanks, and eight 6 foot by 20 foot rectangular tanks all at a depth of 3 feet and constructed of fiberglass. Total holding capacity is over 27,000 gallons of water where we raise the seven species of fish cultured intensively. This is more than twice the volume of water held by the old system.

In addition to this increase in rearing volume, the new facility

has an improved water supply system. Like the old facility, it consists of a recirculation system: water runs through the tanks, is sent through several filtration units (to remove suspended materials and to reduce ammonia levels), into an ultraviolet sterilizer (to reduce disease agents) and finally aerated before being sent back through the tanks. This new system has the

ability to recirculate nearly three times more water than the old system. Two separate recirculation loops ensure every tank in the building can receive two different temperatures of heated water. Some species prefer 70-degree water, like northern pike, muskellunge and tiger muskies. Other warmwater fish prefer 80 degree water, such as hybrid striped bass, channel catfish and bluegill

sunfish. Lake trout, the only cold water species raised at this hatchery, utilizes straight spring water (52 degrees), also available to every tank. All other warmwater species are raised outdoors in earthen ponds.

Visitation to the new Hackettstown Hatchery facility is not yet available as further renovations must be completed before opening to the public. Plans are presently underway for the construction of a visitor's center at Hackettstown.

For further information about the progress of the Hackettstown Hatchery or details where warmwater fish from the hatchery are stocked, contact the Division of Fish and Wildlife or visit our website.

# **2001 SUMMARY OF NEW JERSEY**

This is not the full law. Consult the Division of Fish and Wildlife for further details. All persons are reminded that the statutes, code and regulations are the legal authorities.

A fishing license must be worn in a conspicuous place on the outer clothing while engaged in fishing, and must be exhibited to law enforcement personnel on request.

The minimum age at which a fishing license and trout stamp are required has been raised to 16. Youths under 16 may fish without a license or trout stamp. All other regulations and creel limits apply

Anyone age 16 and above must have a valid license to fish the fresh waters of New Jersey with a handline, rod and line or longbow and arrow. This includes privately owned lakes and other waters. Licenses may be obtained from participating county or municipal clerks, or designated agents (sporting goods stores).

#### **Resident Licenses**

It is unlawful for any person to obtain a resident license unless they have actually lived in this state for 6 months immediately prior to the time of application.

#### Licenses for servicemen and women

A person who is on active duty in the armed services of the United States is entitled to fish with a resident license.

#### **Trout Stamp**

No person between the ages of 16 and 69 shall take, attempt to take, possess or kill trout without a valid fishing license and trout stamp.

#### **EXCEPTIONS**

#### Anglers Under 16 Years

No fishing license or trout stamp is required of persons under 16 years old.

#### Fishing on a Farm

Farmers and family members that live on the farm do not need a license to fish on their farm, but must obey the fishing regulations.

#### Licenses for the Blind

Residents afflicted with total blindness may obtain a free license from the division's Trenton office.

#### **Resident Senior Citizens (70 and over)**

Since Jan. 1, 1997, a driver's license or other acceptable proof of age containing date of birth and physical description will function as the actual fishing license for residents 70 and over. No application fee is required, no registration with the Division of Fish and Wildlife is required and no license will be issued. Trout stamps are not required for resident anglers 70 and over.

# Disabled Veteran's Licenses & Permits

Recent legislation signed by Governor Whitman provides for the issuance of free fishing licenses and permits and stamps for resident disabled veterans.

For the purposes of this program, the legislation defines Disabled Veterans as: ". . . any resident of New Jersey who has been honorably discharged or released under honorable circumstances from active service in any branch of the Armed Forces of the United States and who has been declared by the United States Department of Veteran Affairs, or its successor, to have a service-connected disability of any degree. . ."

Disabled Veteran hunting licenses are available at the Division's Trenton office, as well as all Division field offices.

#### **REPLACEMENT OF LOST LICENSES**

Duplicate fishing licenses are issued at all law enforcement regional offices, the Pequest Trout Hatchery and Natural Resource Education Center, and the division's Trenton office. Each licensee is provided with a license and a receipt. Be sure to keep the receipt separate from your license, so that if the actual license is lost, you can take the receipt to any of the above offices and get a replacement for \$2.00. Stamps cannot be replaced.

#### REVOCATION

Anyone convicted of a second violation against fish and/or wildlife within a period of 5 years will have their New Jersey licenses revoked for 2 years.

#### **BOUNDARY WATERS**

#### **Delaware River**

New Jersey or Pennsylvania fishing licenses are recognized on both shorelines, and anglers may launch a boat from either shore. On returning, an angler may have in possession any fish which might be legally taken according to the regulations of the state from which the angler launched his/her boat.

Angling may be done with 2 rods, each with one line, or 2 handlines, or one of each. Not more than 3 single hooks or 3 burrs of 3 hooks each may be used per line.

There is a six fish daily creel limit on American shad.

The trout season for the Delaware River extends from April 10 through September 30 with no minimum size limit and a daily bag of 5 trout.

The size limit for striped bass and hybrid bass in the Delaware River is one fish greater than or equal to 24" but less than 28" and one fish 28" or greater (includes both species). The season for striped bass/hybrid bass downstream of Rt. 1 Bridge extends from March 1 through 31 and June 1 through December 31. Upstream of Rt. 1 Bridge the season extends from March 1 through December 31.

Spears (not mechanically propelled) and longbows may be used to take shad, eels, carp, suckers, herring and bullheads by properly licensed anglers except within 825 ft. of an eel weir.

#### Greenwood Lake

New York and New Jersey licenses are legal anywhere on the lake from a boat only. Fishing is permitted 24 hours a day. Bow and arrow fishing for carp, suckers, herring, catfish and eels is permitted. Ice fishermen may not use more than five tip-ups and two hand held devices. All ice fishing devices that are not hand held must be plainly marked with the name and address of the angler.

See also page 17 for additional regulations relating to Greenwood Lake and the Delaware River.

#### **GENERAL FISHING REGULATIONS**

#### It is Unlawful:

- To take or attempt to take any fish in fresh waters by any manner except in the manner commonly known as angling with handline or with rod and line, or as otherwise allowed by law.
- To fish, place any contrivance for the taking of fish, or attempt to catch or kill fish by any manner or means in any fish ladder, or within 100 feet (or as posted) of any fish ladder entrance or exit during the period of March 1 through June 30.

# FRESHWATER FISHING LAWS



#### It is Unlawful To:

- spear fish in fresh waters. (See exception for Del. River, page 8.)
- possess or use any contrivance in fishing with more than nine hooks or more than three burrs of three hooks.
- use set lines in waters inhabited by pickerel, walleye, bass or trout.
- erect, permit the erection of, or maintain unlawful contrivances for taking fish.
- use explosives to take fish.
- use cast nets in fresh waters.
- trespass on posted property to fish without permission from the landowner. A fishing license doesn't authorize trespass on private property.
- tag fish without a permit.

The foul hooking of largemouth bass, smallmouth bass, striped bass, chain pickerel, northern pike, muskellunge, walleye, brook trout, brown trout, lake trout and rainbow trout or any of the hybrids thereof, is prohibited in open waters. Any of the aforementioned fish so hooked must be immediately returned to the water. This does not apply to fish taken through the ice during the ice fishing season. Snagging of any species is prohibited in Monksville Reservoir and its tributaries, including the Wanaque River upstream of the reservoir.

#### **Fish Tagging**

No person may tag or mark and release a fish without first obtaining a special permit issued by the division at its discretion. Fish stocking permits will be accepted as an alternative to this permit. This requirement does not apply to tags issued by the division. Contact the Lebanon Fish Lab at 908/236-2118 for application information.

#### **Possession of Fish**

"Possession" refers to all fish, alive or dead, under the control of the angler. No more than the daily creel limit of any fish for one person may be held on a stringer or in a container. On board containers in boats may only contain the combined daily creel limit of any fish for each legal angler.

#### Waste of Fish

Fish of any species, which are purposely killed, will become part of the fishermen's daily bag limit and must be removed from the waters they were taken from, as well as any adjacent lands, and either used or otherwise properly disposed of. This does NOT apply to fish that are released while still alive.

#### Sale of Fish

Pickerel, walleye and perch caught through the ice cannot be sold. It is illegal to sell any smallmouth or largemouth bass, except for stocking. It is illegal to import or export smallmouth or largemouth bass into the state for commercial purposes.

Trout or landlocked salmon which have been artificially propagated may be sold at any time for food purposes if properly tagged in accordance with the division's rules or the rules of the state in which the fish have been raised.

It is illegal to offer for sale any striped bass.

#### Baitfish

Any person who has a fishing license or is entitled to fish without a license may take up to 35 baitfish per day in fresh waters with a seine not over 50 feet long, in ponds and lakes of over 100 acres, and in other fresh waters with a seine not over 30 feet in length, or half the width of the stream at the point of use. whichever is less. Minnow traps not larger than 24 inches in length with a funnel mouth no greater than 2 inches in diameter, and an umbrella net no greater than 3.5 feet square may be used in any freshwaters of the state. In trout stocked waters (see pages 10, 11, 12) it is prohibited to net or trap baitfish from March 18 to June 15 except where provided. For the remainder of the year, up to 35 baitfish per person per day may be taken with a seine not over 10 feet in length and 4 feet in depth or a minnow trap not larger than 24 inches in length with a funnel mouth no greater than 2 inches in diameter or an umbrella net no greater than 3.5 feet square. Up to 35 per day of alewife or blueback herring in the aggregate, may be take per person with a dip net not more than 24 inches in diameter, hook and line or as otherwise provided for. Possession limit is one day's limit regardless of the intent to use these fish.Baitfish may be taken from the freshwaters of the state in numbers greater than 35 per day, under special permit issued by the division in its discretion (see p. 3)

#### Fish Stocking

Fish or fish eggs shall not be placed into, drained into or placed where they can run, flow, wash or be emptied into any of the fresh waters of the state without first obtaining a permit (see p. 3)

#### **Snapping Turtles, Bull Frogs and Green Frogs**

Any person who has a fishing license or is entitled to fish without a license may take snapping turtles, bull frogs and green frogs by means of spears, hooks, dip nets not more than 24 inches in diameter, traps or by hand. The use of set lines is prohibited.

The open season for taking of snapping turtles shall extend from January 1, 2001 through April 30, 2001 and from June 16, 2001 through April 30, 2002. The open season for the taking of bull frogs and green frogs shall be from January 1, 2001 through March 31, 2001 and from July 1, 2001 through March 31, 2002.

The daily limit for snapping turtles is 3. The daily limit for bull frogs and green frogs is 15 in total. Snapping turtles, bull frogs and green frogs may be taken in numbers greater than the daily limit under special permit issued by the Division of Fish, Game and Wildlife at its discretion (see p.3).

#### **Ice Fishing**

Ice fishing shall be permitted whenever ice is present. (See separate regulations for trout-stocked waters.)

A person while ice fishing may use not more than five devices for taking fish. The types of devices that may be used are:

- Ice supported tip-ups or lines with one single pointed hook attached, or one burr of 3 hooks that measure not more than 1/2 inch from point to shaft;
- **2.** An artificial jigging lure with not more than one burr of three hooks that measure not more than 1/2 inch from point to point;
- 3. An artificial jigging lure with not more than three single hooks measuring not more than 1/2 inch from point to shaft;
- **4.** An artificial jigging lure with a combination of the hook limitations described in 2 and 3 above.

Expressly prohibited are any devices with automatic hook setting capability. Natural bait may be used on the hooks of the artificial jigging lures. All devices that are not hand-held must bear the name and address of the user and can't be left unattended.

When ice is not present, open water regulations will be in effect (see separate regulations for Greenwood Lake).

Carp and suckers may be taken with net under the ice. Suckers may be taken through the ice by means of hooks directly attached to a rigid handle, the hooks not to exceed three in number, between December 1 and March 1.

#### **Bow and Arrow Fishing**

Any species of fish, except brook, brown, lake or rainbow trout, landlocked Atlantic salmon, largemouth or smallmouth bass, striped bass or any of its hybrids, pickerel, northern pike, walleye, muskellunge or any of its hybrids, may be taken at any time by use of a longbow and arrow with line attached by the holder of a proper fishing license (see regulations for the Delaware River and Greenwood Lake). A fishing license is required.

#### Pollution—Draining Waters—Dams

It is unlawful to directly or indirectly pollute waters of the state. It is illegal to draw off water or place screens in water without permission of the division (see p. 3). It is illegal to construct a dam in any water of this state which is a runway for migratory fish without installing a fish ladder or other contrivance that permits fish to pass over the dam in either direction. Report pollution or other offenses to 609-292-7172 or the Operation Game Thief Line (800-222-0456).

It is illegal to fish or attempt to catch or kill fish by any manner or means in any waters for which the Director of the Division of Fish, Game and Wildlife, upon approval by the Fish and Game Council, issues an Emergency Closure Notice. Such notification is effective and/or rescinded immediately upon public notification. Emergency closures shall be based upon imminent threat to the well-being of the fishery resources, and/or its users, and may include any exceptions to the total ban of fishing that the Director deems practical.

The season, size and creel limits for freshwater species apply to all waters of the state, including tidal waters.

## 2001 TROUT FISHING REGULATIONS

#### Trout Season and Daily Creel Limit

The trout season for 2001 begins at 12:01 a.m., January 1, and extends to midnight, March 18, 2001. The trout season shall re-open at 8:00 a.m. Saturday, April 7, 2001 and extend to and include March 17, 2002. Between midnight on March 18, 2001 to 8:00 a.m. on April 7, 2001 it is illegal to fish for any species of fish in ponds, lakes or those portions of streams that are listed herein for stocking during 2001.

No person shall take, kill or have in possession in one day more than 6 in total of brook trout, brown trout, rainbow trout or hybrids thereof during the period extending from 8:00 a.m. April 7, 2001 until midnight May 31, 2001 or more than 4 of these species during the periods of January 1, 2001 to midnight March 18, 2001 and June 1, 2001 to midnight March 17, 2002.

Only one creel limit of trout may be in possession. Trout may be caught once the creel is reached if they are immediately returned to the water unharmed. Separate stringers or buckets must be used for each person's catch; two people may not share a stringer or a bucket. On board containers in boats may only contain the combined daily creel limit for each legal angler on board.

Exceptions to the trout season and/or daily creel limit occur on the following: Lake Hopatcong, Prospertown Lake, Pompton Lake, Manasquan Reservoir, Spruce Run Reservoir, Delaware River, Greenwood Lake, Farrington Lake and Lake Shenandoah and Special Regulation Trout Areas. (Consult page 12 and 13 for details.) Also Canistear Reservoir, Clinton Reservoir and the section of the Pequannock River regulated as a Wild Trout Stream are within the Newark Watershed which has a limited season that closes in late October and re-opens on the opening day of trout season each spring. For further information contact the Watershed at 973-697-2850.

Size limits and creel limits on species other than trout are in accordance with statewide regulations.

The division reserves the right to suspend stocking when emergency conditions prevail.

#### TROUT STOCKED WATERS WITH NO IN-SEASON CLOSURES

The waters listed below are open during the entire in-season stocking. For details on what's being stocked and when, call the Trout Hotline (in April, May, October and December) at 609-633-6765. This recorded message is updated weekly. Or visit our website at www.state.nj.us/dep/fgw.

Note that the number in parentheses indicates the anticipated number of in season stockings (between opening day and May 31). A zero indicates that the water will only be stocked pre-season (before opening day).

#### Atlantic County

Birch Grove Park Pond—Northfield (4) Hammonton Lake—Hammonton (4)

#### **Bergen County**

Hackensack River-Lake Tappan to Harriot Avenue, Harrington Park (4) Hohokus Brook—Forest Road to Whites Pond (4) Indian Lake—Little Ferry (4) Mill Pond—Park Ridge (3) Pascack Creek-Orchard Street, Hillsdale, to Lake Street, Westwood (4) Saddle River-State line to Dunkerhook Rd., Fairlawn (5) Scarlet Oak Pond- Mahwah (0) Tenakill Creek—Closter, entire length (3) Whites Pond-Waldwick (4)

#### **Burlington County**

Crystal Lake—Willingboro (4) Laurel Pond—Mt. Laurel (3) Rancocas Creek, Southwest Br.-Medford, Mill Street Park to Branch St. Bridge (4) Sylvan Lake—Burlington (3)

#### Camden County

Haddon Lake-Audubon (0) Oak Pond—Sicklerville (4) Rowands Pond-Clementon (4)

#### **Cape May County**

Dennisville Lake—Dennisville (3) West Pond-Cape May Court House (4)

#### **Cumberland County**

Bostwick Lake—Friesburg (3) Cohansey River-Dam at Seeleys Pond to Powerline above Sunset Lake, Bridgeton (4) Giampietro Park Lake—Vineland (3) Mary Elmer Lake—Bridgeton (3) Maurice River—Willow Grove Lake Dam to Sherman Ave, Vineland (4) Shaws Mill Pond—Newport (3)

#### Essex County

Branch Brook Park Lake-Newark (4) Clarks Pond—Bloomfield (0) Diamond Mill Pond—Millburn (3) Verona Park Lake—Verona (4)

#### **Gloucester County**

Greenwich Lake—Gibbstown (3) Grenloch Lake—Turnersville (3) Harrisonville Lake—Harrisonville (3) Iona Lake—Iona (3) Mullica Hill Pond—Mullica Hill (3) Swedesboro Lake—Swedesboro (3) Westville Lake—Westville (0)

#### **Hudson County**

West Hudson County Park Pond—Harrison (0) Woodcliff Lake-James J. Braddock Park, North Bergen (4)

#### **Hunterdon County**

- Amwell Lake-East Amwell (3) Beaver Brook-Clinton Township, entire length
- (2)Capoolong Creek—Pittstown, entire length (5) Delaware-Raritan Feeder Canal-Bulls Island to Hunterdon/Mercer County line (6)
- Hakihokake Creek-Holland Township, entire length (2)
- Lockatong Creek-Kingwood Township, entire length (5)
- Mulhockaway Creek-Pattenburg, source to Spruce Run Reservoir (5)
- Neshanic River-Kuhl Road to Hunterdon County Route 514 (2)
- Nishisakawick Creek-Frenchtown/ Everittstown-entire length (2)
- Rockaway Creek-Readington Township, entire length (4)
- Rockaway Creek, S. Br.-Lebanon to Whitehouse, entire length (5)
- Round Valley Reservoir—Clinton Township (3) Spring Mills Brook—Spring Mills, entire length
- (2)
- Spruce Run-Glen Gardner and Lebanon Township, entire length (5)
- Spruce Run Reservoir—Clinton (3)
- Sidney Brook-Grandin, entire length (1)
- Wickecheoke Creek-Covered Bridge, Rt. 604,
- Sergeantsville to Delaware River (2)

#### **Mercer County**

- Assunpink Creek-Assunpink Site 5 Dam upstream of Rt. 130 Bridge to Carnegie Rd., Hamilton Twp. (4)
- Colonial Lake—Lawrence Township (3) Delaware Raritan Canal-Mulberry St., Trenton

to Alexander St., Princeton (4) Delaware Raritan Feeder Canal-Hunterdon/Mercer County line to Upper Ferry Road Bridge (6) Rosedale Lake—Rosedale (3) Stony Brook—Woodsville to Port Mercer (4)

#### Middlesex County

- Farrington Lake—North Brunswick (3) Hooks Creek Lake—Cheesequake State Park (4) Ireland Brook-Farrington Lake to point 500 ft. upstream of Riva Ave. (2)
- Lake Papaianni—Edison (0)
- Lawrence Brook-Dam at Farrington Lake to 2nd RR Bridge (Raritan Railroad) below Main
- St., Milltown (4) Roosevelt Park Pond-Edison Township (3)

#### Monmouth County

- Englishtown Mill Pond-Englishtown (3) Garvey's Pond-Navesink (3)
- Hockhockson Brook—Hockhockson Road to
- Garden State Parkway Bridge (northbound) (5)
- Holmdel Park Pond—Holmdel (3)
- Mac's Pond-Manasquan (0)
- Manasquan Reservoir—Howell Township (3) Mingamahone Brook—Farmingdale, Hurley
- Pond Road to Manasquan River (5)
  - Mohawk Pond—Red Bank (4)
  - Pine Brook—Tinton Falls, Jersey Central Railroad to Hockhockson Brook (2)
  - Shadow Lake—Red Bank (3)
  - Shark River—Hamilton, Route 33 to Remsen Mill Road (5)
  - Spring Lake—Spring Lake (3)
  - Takanassee Lake—Long Branch (4)
  - Topenemus Lake—Freehold (3)
  - Yellow Brook—Heyers Mill Road to Muhlenbrink Rd., Colts Neck Township (2)

#### Morris County

- Beaver Brook-Rockaway, entire length Burnham Park Pond—Morristown (4) Drakes Brook—Flanders, entire length (3) Hibernia Brook—Hibernia, entire length (5) India Brook-Mountainside Ave. to Rt. 24, Ralston, entire length (5)
- Lake Hopatcong—Lake Hopatcong (3) Lake Musconetcong-Netcong (3)

- Mill Brook—Center Grove, entire length (2)
- Mt. Hope Pond-Mt. Hope (3)
- Passaic River—White Bridge to Dead River (4) Pompton River-Pequannock Township (see
- Passaic Co.) (4) Russia Brook-Jefferson Twp., Ridge Rd. to Lake Swannanoa (2)
- Speedwell Lake—Morristown (4) Whippany River—Tingley Road, Morris Twp. to Ridgedale Ave., Morristown (2)

#### Ocean County

Lake Shenandoah-Lakewood, Ocean County Park (3)

Prospertown Lake—Prospertown (3)

#### Passaic County

- Barbours Pond—West Paterson (3)
- Clinton Reservoir-Newark Watershed (3) Monksville Reservoir—Hewitt (3)
- Oldham Pond—North Haledon (3)
- Pequannock River-Route 23, Smoke Rise to
- Paterson—Hamburg Turnpike, Pompton Lakes (6)
- Pompton Lake—Pompton Lakes (3) Pompton River-Pompton Lake to Newark-
- Pompton Turnpike (4) Ringwood Brook-State line to Sallys Fond,

Ringwood Park (5)

Shepherd Lake-Ringwood State Park (3)

#### Salem County

Harrisonville Lake-Harrisonville (3) Maurice River-Willow Grove Lake Dam to

Sherman Avenue, Vineland (4) Riverview Beach Pond—Pennsville Township (4) Schadlers Sand Wash Pond—Pennsgrove (3)

#### Somerset County

- Harrison Brook-Liberty Corner, entire length (1)
- Lamington River-Rt. 523 (Lamington Road) at Burnt Mills to Jct. with the North Branch of Raritan River (4)
- Middle Brook, E. Br.—Martinsville, entire length (2)

Passaic River-White Bridge to Dead River (4) Peapack Brook—Peapack-Gladstone, entire

- length (5) Raritan River-Jct. of Raritan River N. Br., and S.
- Br., to Rt. 206 bridge (4) Rock Brook-Zion, entire length (1)
- Spooky Brook Park Pond—Franklin (0)

#### Sussex County

- Alms House Pond-Myrtle Grove, Hampton Twp, entire length. (3)
- Andover Junction Brook—Andover, entire length (2)

Biers Kill-Shaytown, entire length (2)

- Big Flat Brook, Upper-Saw Mill Pond, High Point State Park to 100 ft. above Steam Mill Bridge on Crigger Road, Stokes St. Forest (4)
- Blue Mountain Lake-Delaware Water Gap NRA (3)
- Canistear Reservoir—Newark Watershed (3)
- Clove River-jct. of Route 23 and Mt. Salem Rd. to Route 565 bridge (5)
- Cranberry Lake—Byram Township (3)
- Culvers Creek—Frankford Twp., entire length (5)
- Dry Brook—Branchville, entire length (3) Franklin Pond Creek-Hamburg Mt. W.M.A., entire length (5)
- Glenwood Brook-Lake Glenwood to State line (2)
- Lake Aeroflex—Andover (3)

Lake Hopatcong—Lake Hopatcong (3)

- Lake Musconetcong—Netcong (3)
- Lake Ocquittunk—Stokes State Forest (3)

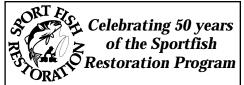
- Little Flat Brook-Sandyston Twp., entire length (5)
- Little Swartswood Lake—Swartswood (3) Lubbers Run-Byram Township, entire length (5)
- Neldon Brook—Swartswood, entire length (2) Papakating Creek-Plains Road bridge to Route 565, Pellettown (2)
- Papakating Creek, W. Br.—Libertyville, entire length (2)
- Pond Brook—Middleville, entire length (5) Roy Spring Brook—Stillwater, entire length (1) Saw Mill Pond—High Point State Park (3)
- Shimers Brook—Montague Twp., entire length (2)
- Silver Lake—Hamburg Mountain WMA (0)
- Stony Lake—Stokes State Forest (3)
- Swartswood Lake—Swartswood (3)
- Trout Brook—Middleville, entire length (2)
- Tuttles Corner Brook-Stokes State Forest, entire length (2)
- Waywayanda Lake-Vernon (3)

#### Union County

- Green Brook-Route 527, Berkeley Heights to Route 22, Scotch Plains (2)
- Lower Echo Park Pond—Mountainside (3) Milton Lake-Madison Hill Road Bridge to
- Milton Lake Dam, Rahway (4) Rahway River—I-78 bridge, Springfield to St. George Ave. (Route 27), Rahway (4)
- Seeleys Pond—Berkeley Heights (3)
- Warinanco Park Pond-Roselle (0)

#### Warren County

- Barkers Mill Brook—Vienna, entire length (1) Beaver Brook-Silver Lake Dam to Pequest River (4)
- Blair Creek-Hardwick Center to Blair Lake (2) Blair Lake—Blairstown (3)
- Buckhorn Creek—Roxburg, entire length (2) Columbia Lake and Gatehole—Knowlton Twp. (3)
- Furnace Brook—Oxford, entire length (2)
- Furnace Lake—Oxford (3)
- Honey Run-Swayzes Mill Road to Route 519, Hope Township (2)
- Jacksonburg Creek—Jacksonburg, entire length (2)
- Lopatcong Creek-Route 519 to South Main Street, Phillipsburg (5)
- Merrill Creek Reservoir—Stewartsville (1)
- Mountain Lake—Buttzville (3)
- Pohatcong Creek—Mt. Bethel to Route 31 (2) Pophandusing Creek-Oxford Road, Hazen to Delaware River (2)
- Roaring Rock Brook-Brass Castle, entire length (2)
- Trout Brook—Hackettstown, entire length (2) Trout Brook—Hope, entire length (2) White Lke—Hardwick(1)



Every time you purchase fishing equipment, you contribute to the enhancement of sportfisheries throughout the United States. Each year, in addition to license fees, U.S. anglers contribute nearly \$300 million to sport fisheries enhancement projects across the nation. Most do this unknowingly through user fees collected through the Federal Aid in Sport Fish Restoration program.

It was in 1950 that the original Sport Fish Restoration (or Dingell-Johnson Act) was passed. This legislation, supported by the sporting community and the fishing tackle industry, is still in effect. It applies a 10-percent manufacturers excise tax to fishing rods, reels and creels as well as artificial lures, baits and flies. The money collected through this tax or "user fee" is specifically earmarked for states and is to be used only for projects that enhance sport fishing.

These are some of the past and present projects funded by the Sport Fish Restoration Program related to freshwater fisheries in New Jersey:

fish population surveys of dozens of lakes

evaluations of the introduction of alternative warm/cool water species i.e., hybrid striped bass, northern pike, tiger muskie, walley and channel catfish

significant portion of the Hackettstown Hatchery's annual operating budget

trout stream classification evaluations

evaluation of the introduction of lake trout in RoundValley Reservoir

the fish health project

annual adult American shad population estimate

and juvenile outmigration index in the **Delaware River** 

- evaluation of the American shad run in the Raritan River using remote video monitoring
- aquatic education programs, including the AquaticWild Project
- construction of numerous boat launching facilities such as Union Lake, Menantico Ponds, TuckahoeWMA
- purchase of a state-of-the-art electrofishin boat
- plus numerous other studies, investigation, manage ment and development efforts.

New Jersey anglers can be proud of the contribution they make to the enhancement and conservation of both our own and the nation's sportfish populations.

<b>TROUT FISHING REGULATIONS - 2001</b>				
TROUT - GENERAL (	BROOK. BROW	N. RAINBOW & I	LAKE TROUT AND HYBRIDS THEREOF)	
SEASON	MIN. SIZE		EXCEPTIONS	
January 1 to March 18	7 inches	4	1) Waters with in-season stocking closures are closed to fishing 5 a.m. to 5 p.m. on	
March 19 to April 8 at 8 a.m.		hibited on all d for stocking	<ul> <li>days listed for stocking (see listing below).</li> <li>2) Special regulation areas (wild trout streams, year round &amp; seasonal trout conservation areas, fly fishing &amp; no kill areas, trophy &amp; holdover trout lakes).</li> <li>3) Lk. Hopatcong, Prospertown Lake, Manasquan Res., Farrington Lake, Pompton Lake, Lake</li> </ul>	
April 7 at 8 a.m. to May 31	7 inches	6	Shenandoah and Spruce Run Res fishing is permitted during the period Mar. 19 to	
June 1 to December 31	7 inches	4	April 8 at 8 a.m. All trout caught during this period must immediately be released. 4) Greenwood Lk. & Delaware River - see separate regulations for Boundary Waters.	
			SEASON STOCKING DATES king, including all tributaries, for a distance of 100 ft. from the main channel	
Mondays         Met           Mondays         Met           April 9, 16, 23, 30         La           May 7, 14, 21         Torr	<u>edeconk River,</u> edeconk River, akewood <u>kaway River</u> - L <u>is River</u> - Rt. 52	N/Br Aldrich R S/Br Bennetts ongwood Lk. dar 8, Holmansville,	nstream to Bennetts bridge, Manasquan WMA d. bridge to Ridge Ave. Mill dam to twin wooden foot bridge, opposite Lake Park Blvd. on South Lake Drive, n (Jefferson Twp) to Jersey City Reservoir in Boonton to confluence with Maple Root Branch, and Rt. 70 bridge to Rt. 571 bridge v Rt. 23, Hamburg	
		Rt. 31 to Delawa - Budd Lk. dam	re River to jct. with N/Br. Raritan River	
WEDNESDAYS April 11, 18, 25 May 2, 9, 16, 23	itan River, N/Br.	- Peapack Rd. b	ridge in Far Hills to jct. with S/Br. Raritan River	
HURSDAYS         Blac           April 12, 14, 26         May 3, 10, 17, 24	linskill River - a /./Br, Lafayette egs)	nd E/Br. and W/E Twp., to Columbia	posted Black River Fish & Game Club property at the lower end of Hacklebarney State Park <u>ir.</u> - Limecrest RR spur bridge on E/Br., Sparta Twp., and Warbasse Jct. Rd. to (Rt. 663) on a Lake (Exception: E/Br open for fishing but subject to year-round trout conservation area on Lk. (including Potash Lake)	
FRIDAYS         Big           April 13, 20, 27         Mus           May 4, 11, 18, 25         Peg	Flat Brook - 10 conetcong Rive	) ft. above Steam er - Lk. Hopatcon Irce downstream	Mill bridge on Crigger Rd. in Stokes S.F. to Delaware River g dam to Delaware R. including all mainstream impoundments except for Lk. Musconetcong to Delaware River m to jct. with Pequannock River, excluding Wanaque Res., Monksville Res. and Lk. Inez	
TROUT STOCKED WA	TERS WITH	OUT CLOSEL	IN-SEASON STOCKING DATES	
Cor	sult pages 10	and 11 for a con	nplete list.	
WILD TROUT STREA	MS			
SEASON	MIN. SIZE	DAILY LIMIT	RESTRICTIONS (in effect year round)	
April 7 at 8 a.m. to Sept. 15	7 inches	2	1) Only artificial lures may be used.	
Jan. 1 to April 7 at 8 a.m. & Sept. 16 to Dec. 31	(see # 3) Catch & F	Release Only	<ol> <li>2) Possession or use of bait (live or preserved) or any substance (natural or synthetic) that contains a concentration of bait scent is prohibited.</li> <li>3) The minimum size for brown trout in Van Campens Bk. &amp; Pequannock R. is 12 inches.</li> </ol>	
Bear Creek (Southtown) Bear Swamp Brook (Mahwa Black Brook (Clinton WMA) Burnett Brook (Ralston) Cold Brook (Oldwick) Dark Moon Brook (Johnsont Dunnfield Creek (Del. Water Flanders Brook (Flanders) Hances Brook (Penwell) Hickory Run (Califon) India Brook (source to Moun side Ave., Mendham)	h) (Bu Ledg Little burg) Merr Gap) Mill E <u>N/Br</u> (M Park tain- Pass	n Grove Brook ernardsville) ewood Brook (L York Brook (Litt erson Brook (Po ill Creek (Stewa Brook (Montague Rockaway Cree ountainville) er Brook (Stokes aic River (sourc rnardsville)	le York)       bridge immediately upstream       Turkey Brook (Mt. Olive)         ttersville)       of Charlottesburg Res.)       Van Campens Brook (Delaware         trtsville)       Rhineharts Brook (Hacklebarney       Water Gap Nat'l Recreation         a)       S.P.)       Macky Run (Clinton Twp.)       West Brook (source downstream to Windbeam Club property)         as S.F.)       (Stephensburg)       Willoughby Brook (Clinton Twp.)	
YEAR ROUND TROU	-	1		
SEASON January 1 to March 18	MIN. SIZE	DAILY LIMIT	RESTRICTIONS (in effect year round)           1) Only artificial lures may be used.	
	15 inches		2) Possession or use of bait (live or preserved) or any substance (natural or synthetic)	
March 19 to April 7 at 8 a.m.		Release Only	<ul> <li>that contains a concentration of bait scent is prohibited.</li> <li>Fishing is permitted during the spring in-season stocking closures which apply to the river All trout caught during these positions muct be immediately released.</li> </ul>	
April 7 at 8 a.m. to Dec. 31	15 inches	1 (see # 3)	the river. All trout caught during these periods must be immediately released.	
Warbasse Jct. (approx. 2.25 <u>S/Br. Raritan River</u> (Morris C Anglers Anonymous propert	miles) county) - a sect y downstream	tion of river, kno to its junction wi	st railroad spur bridge downstream to its confluence with the W/Br. Paulinskill at wn locally as the Claremont Stretch, extending from the downstream end of the posted th Electric Brook (approx. 1.1 miles) wood Pk. in Dover Twp, defined by markers, downstream to the Rt. 571 bridge (approx. 1	

OF A CON	MINL OUTE	DAUX				
SEASON	MIN. SIZE	DAILY LIMIT	r RESTRICTIONS			
January 1 to March 18	15 inches		1) Only artificial lures may be used.	hatanaa (aatuu		
March 19 to midnight April 6	Catch & Release Only Fishing Prohibited		<ul> <li>2) Possession or use of bait (live or preserved) or any substance (natural or synthetic) that contains a concentration of bait scent is prohibited.</li> <li>3) Pequest R fishing is not permitted during the first six in-season stocking closure dates. Fishing is permitted during the last in season stocking closure date (May 25)</li> </ul>			
April 7 (12:01 am to 8 am)						
April 7 at 8 a.m. to May 21 Gear restrictions do not apply	7 inches	6	but all trout caught between 5 a.m. and 5 p.m. must be		eleased.	
May 21 to Dec. 31	15 inches	1				
	nty) - from the (	, Conrail Railro	idge at Smoke Rise downstream to the Rt. 23 bridge at Smith bad bridge located upstream of the Pequest Trout Hatchery Ac		,	
FLY FISHING AREAS	5					
SEASON	MIN. SIZE	DAILY LIMIT	T RESTRICTIONS			
January 1 to March 18	7 inches	4				
March 19 to April 7 at 8 a.m.	Fishing no	t permitted	<ol> <li>Only artificial flies are allowed, which are expressly limit bucktails, pymphs and streamers. Expressly prohibited</li> </ol>	ited to dry flies	, wet flies,	
April 7 at 8 a.m. to April 16 at 5 a.m. Gear restrictions do not apply except on Blewett Tract	7 inches	6	<ul> <li>bucktails, nymphs and streamers. Expressly prohibited are metal, plastic, lures, plugs, spinners, and flies with spinners attached or any multiple-ho device. Spinning reels or any type of angling whereby a fly is cast directly reel are expressly prohibited.</li> <li>Possession or use of bait (live or preserved) or any substance (natural or</li> </ul>		e-hooked ectly from the	
April 16 at 5 a.m. to May 31	7 inches	6	<ul> <li>that contains a concentration of bait scent is prohibited</li> <li>3) Fishing is not permitted during the in-season stocking of</li> </ul>			
June 1 to December 31	7 inches	4				
NO KILLAREA Open to fishing year during the in season st All trout caught must be im <u>Musconetcong River</u> (Morri Rt. 24 bridge downstream 1	ocking closure nmediately rele s/Warren Cour	s. ased. 2) ties) - 3)	RESTRICTIONS (in effect year round Only artificial flies are allowed, which are expressly limited to nymphs and streamers. Expressly prohibited are metal, plastic ners, and flies with spinners attached or any multiple-hooked any type of angling whereby a fly is cast directly from the ree Only single pointed barbless hooks may be used. Possession or use of bait (live or preserved) or any substance contains a concentration of bait scent is prohibited.	dry flies, wet f c, or wooden lu device. Spinni l are expressly	res plugs, sp ng reels or prohibited.	
the river into the Joh			Fishing is not permitted during the in-season stocking closure		/nthetic) tha	
TROPHY TROUT I AR	ES			es.	Inthetic) that	
TROPHY TROUT LAK		4)				
TROPHY TROUT LAK	KES SPECI	4)	SEASON	es. MIN. SIZE		
LOCATIONS	SPECI brown & raint	4) ES bow trout	SEASON January 1 to December 31	MIN. SIZE	DAILY LIN 2	
	SPECI brown & raint lake tro	4) ES bow trout Ja	SEASON January 1 to December 31 anuary 1 to September 15 and December 1 to December 31	MIN. SIZE 15 inches 15 inches	DAILY LIN 2 2	
LOCATIONS	SPECI brown & raint lake tro brown & raint	4) ES 2 bow trout 3 bow trout 4	SEASON January 1 to December 31 anuary 1 to September 15 and December 1 to December 31 January 1 to December 31	MIN. SIZE 15 inches 15 inches 15 inches	DAILY LIN 2 2 2	
LOCATIONS Merrill Creek Reservoir	SPECI brown & raint lake tro brown & raint lake tro	4) ES 2 bow trout 3 bow trout 4	SEASON January 1 to December 31 anuary 1 to September 15 and December 1 to December 31	MIN. SIZE 15 inches 15 inches	DAILY LIN 2 2	
LOCATIONS Merrill Creek Reservoir Round Valley Reservoir HOLDOVER TROUT I	SPECI brown & raint lake tro brown & raint lake tro LAKES	4) ES // Ja bow trout // Ja bow trout // Ja	SEASON January 1 to December 31 anuary 1 to September 15 and December 1 to December 31 January 1 to December 31 anuary 1 to September 15 and December 1 to December 31	MIN. SIZE 15 inches 15 inches 15 inches 20 inches	<b>DAILY LIN</b> 2 2 2 1	
LOCATIONS Merrill Creek Reservoir Round Valley Reservoir HOLDOVER TROUT I LOCATIONS	SPECI brown & raint lake tro brown & raint lake tro	4) ES // Ja bow trout // Ja bow trout // Ja	SEASON January 1 to December 31 anuary 1 to September 15 and December 31 January 1 to December 31 anuary 1 to September 15 and December 1 to December 31 SEASON	MIN. SIZE 15 inches 15 inches 15 inches 20 inches MIN. SIZE	DAILY LIN 2 2 1 DAILY LIN	
LOCATIONS Merrill Creek Reservoir Round Valley Reservoir HOLDOVER TROUT I LOCATIONS Clinton Reservoir Lake Aeroflex	SPECI brown & raint lake tro brown & raint lake tro LAKES SPECI	4) ES // Ja bow trout // Ja	SEASON January 1 to December 31 anuary 1 to September 15 and December 1 to December 31 January 1 to December 31 anuary 1 to September 15 and December 1 to December 31 SEASON January 1 to March 18	MIN. SIZE 15 inches 15 inches 15 inches 20 inches MIN. SIZE 7 inches	DAILY LIN 2 2 1 DAILY LIN 2	
LOCATIONS Merrill Creek Reservoir Round Valley Reservoir HOLDOVER TROUT I LOCATIONS Clinton Reservoir Lake Aeroflex Lake Wawayanda Monksville Reservoir	SPECI brown & raint lake tro brown & raint lake tro LAKES	4) ES // Ja bow trout // Ja	SEASON January 1 to December 31 anuary 1 to September 15 and December 1 to December 31 January 1 to December 31 anuary 1 to September 15 and December 1 to December 31 SEASON January 1 to March 18 March 19 to April 7 at 8 a.m.	MIN. SIZE 15 inches 15 inches 15 inches 20 inches MIN. SIZE 7 inches Catch & R	DAILY LIN 2 2 1 DAILY LIN 2 selease Only	
LOCATIONS Merrill Creek Reservoir Round Valley Reservoir HOLDOVER TROUT I LOCATIONS Clinton Reservoir Lake Aeroflex Lake Wawayanda Monksville Reservoir Shepherd Lake Swartswood Lake	SPECI brown & raint lake tro brown & raint lake tro LAKES SPECI	4) ES // Ja bow trout // Ja	SEASON January 1 to December 31 anuary 1 to September 15 and December 1 to December 31 January 1 to December 31 anuary 1 to September 15 and December 1 to December 31 SEASON January 1 to March 18 March 19 to April 7 at 8 a.m. April 7 at 8 a.m. to May 31	MIN. SIZE 15 inches 15 inches 20 inches 20 inches 7 inches Catch & R 7 inches	DAILY LIN 2 2 2 1 DAILY LIN 2 release Only 4	
LOCATIONS Merrill Creek Reservoir Round Valley Reservoir HOLDOVER TROUT I LOCATIONS Clinton Reservoir Lake Aeroflex Lake Wawayanda Monksville Reservoir Shepherd Lake Swartswood Lake White Lake (Warren Co.)	SPECI brown & raint lake tro brown & raint lake tro lake tro LAKES SPECI all trout sp	4) ES // Ja bow trout // Ja bow trout // Ja bow trout // Ja bow trout // Ja	SEASON January 1 to December 31 anuary 1 to September 15 and December 1 to December 31 January 1 to December 31 anuary 1 to September 15 and December 1 to December 31 SEASON January 1 to March 18 March 19 to April 7 at 8 a.m.	MIN. SIZE 15 inches 15 inches 15 inches 20 inches MIN. SIZE 7 inches Catch & R	DAILY LIN 2 2 1 DAILY LIN 2 elease Only	
LOCATIONS Merrill Creek Reservoir Round Valley Reservoir HOLDOVER TROUT I LOCATIONS Clinton Reservoir Lake Aeroflex Lake Wawayanda Monksville Reservoir Shepherd Lake Swartswood Lake White Lake (Warren Co.)	SPECI brown & raint lake tro brown & raint lake tro LAKES SPECI all trout sp	4) ES Jow trout Jacow trout Jacow trout Jacow trout Strengthere (1997) ES S	SEASON January 1 to December 31 anuary 1 to September 15 and December 1 to December 31 January 1 to December 31 anuary 1 to September 15 and December 1 to December 31 SEASON January 1 to March 18 March 19 to April 7 at 8 a.m. April 7 at 8 a.m. to May 31 June 1 to December 31	MIN. SIZE 15 inches 15 inches 20 inches MIN. SIZE 7 inches Catch & R 7 inches 7 inches	DAILY LIN 2 2 2 1 DAILY LIN 2 celease Only 4 2	
LOCATIONS Merrill Creek Reservoir Round Valley Reservoir HOLDOVER TROUT I LOCATIONS Clinton Reservoir Lake Aeroflex Lake Wawayanda Monksville Reservoir Shepherd Lake Swartswood Lake White Lake (Warren Co.) BOUNDARY WATERS LOCATIONS	SPECI brown & raint lake tro brown & raint lake tro LAKES SPECI all trout sp	4) ES	SEASON January 1 to December 31 anuary 1 to September 15 and December 1 to December 31 January 1 to December 31 anuary 1 to September 15 and December 1 to December 31 SEASON January 1 to March 18 March 19 to April 7 at 8 a.m. April 7 at 8 a.m. to May 31 June 1 to December 31 SEASON	MIN. SIZE 15 inches 15 inches 20 inches 20 inches MIN. SIZE 7 inches 7 inches 7 inches 7 inches MIN. SIZE	DAILY LIN 2 2 2 1 DAILY LIN 2 elease Only 4 2 DAILY LIN	
LOCATIONS Merrill Creek Reservoir Round Valley Reservoir HOLDOVER TROUT I LOCATIONS Clinton Reservoir Lake Aeroflex Lake Mawayanda Monksville Reservoir Shepherd Lake Swartswood Lake White Lake (Warren Co.) BOUNDARY WATERS	SPECI brown & raint lake tro brown & raint lake tro LAKES SPECI all trout sp	4) ES bow trout but Ja bow trout but Ja bow trout but Ja com trout ES ES ecies	SEASON January 1 to December 31 anuary 1 to September 15 and December 1 to December 31 January 1 to December 31 anuary 1 to September 15 and December 1 to December 31 SEASON January 1 to March 18 March 19 to April 7 at 8 a.m. April 7 at 8 a.m. to May 31 June 1 to December 31	MIN. SIZE 15 inches 15 inches 20 inches MIN. SIZE 7 inches Catch & R 7 inches 7 inches	DAILY LIN 2 2 2 1 DAILY LIN 2 release Only 4	

## 2001 Warm and Coolwater Fish Regulations

#### **Conservation Regulations**

Special conservation regulations have been established at Ryker Lake, Sussex County, to protect and maintain the quality of panfish and largemouth bass fisheries.

15 inches

7 inches

none

**Species** Largemouth Bass Sunfish Yellow perch

Minimum Size Daily Limit 2 10 (combined)

#### Largemouth/Smallmouth Bass

The minimum size of largemouth/smallmouth bass is 12 inches, except for Parvin Lake, Assunpink Lake and Delaware Lake (Lunker Bass Lakes) and Ryker Lake where it is 15 inches. The daily creel and possession limit for largemouth/smallmouth bass is 5 in total, except for Parvin Lake, Splitrock Reservoir, Assunpink Lake and Delaware Lake where it is 3, and Ryker Lake where it is 2.

The minimum size limit only on smallmouth bass in Boonton Reservoir is 15 inches with a creel limit of 3.

During the period of April 15 through June 15, the possession of all bass is prohibited and all bass caught shall be immediately returned to the water unharmed

#### **Striped Bass**

It is illegal to take, catch or kill any striped bass from or in any fresh waters of this state by means of a net of any description or by any method other than angling with a hook and line.

It is illegal to possess any striped bass, or parts of a striped bass from which the head and/or tail has been removed (other than while in preparation or being served as food), which is less than the legal minimum size.

The minimum length for striped bass taken from freshwater is one fish greater than or equal to 24" but less than 28" and one fish 28" or greater.

Striped bass may not be taken or possessed during the following periods:

#### **Striped Bass Closed Seasons**

Jan 1-Feb 28-All waters except the Atlantic Ocean from 0-3 miles offshore.

April 1-May 31-Delaware River and tributaries from Trenton Falls downstream to the boundary between New Jersey and Delaware.

The State of Delaware also has a closed season in the Delaware River during this time between the northern boundary of NJ and Delaware, downstream to the south jetty of the Chesapeake and Delaware Canal. In this area, the entire Delaware River is under the jurisdiction of the State of Delaware.

#### **Striped Bass Bonus Fish Program**

The Striped Bass Bonus Fish Program applies to New Jersey's marine and estuarine waters up to the freshwater fishing license line.

An application for fish possession cards may be obtained by sending a stamped, self-addressed, #10 envelope to NJ F&W, Striped Bass Fish Program, PO Box 418, Port Republic, NJ 08241. For a list of Striped Bass Bonus Program Check Stations, call 609-748-2020.

#### Striped Bass Hybrid

The minimum length for striped bass x white bass hybrid is 16 inches and the daily creel and possession limit is 2, except for the Raritan River downstream of the Duke Island Park dam where the daily possession limit and the minimum length is one fish greater than or equal to 24" but less than 28" and one fish 28" or greater.


#### Walleye

The daily creel and possession limit for walleye is 3, statewide, including the Delaware River. The minimum length is 18 inches. A closed season is in effect from March 1, 2001 to April 30, 2001 except for the Delaware River where there is no closed season.

#### **Other Warmwater/Coolwater Fishes**

For tiger musky and muskellunge the daily possession limit is 2 fish in aggregate, and the minimum length is 30 inches (except for Lake Hopatcong, Monksville Reservior and Greenwood Lake where the minimum length is 36 inches and the daily limit is 1 fish; the minimum length for muskellunge in Echo Lake, Newark Watershed, Mountain Lake, Warren Co., is 40 inches). For northern pike, the daily possession limit is 2 fish, and the minimum length is 24 inches. For chain pickerel, the daily possession limit is 5 fish. There is a minimum length of 15 inches at Lakes Hopatcong, Swartswood and Hammonton only. For black and white crappie, the daily

possession limit is 10 fish and the minimum length is 8 inches. For channel catfish the daily possession limit is 5 fish and the minimum length is 12 inches. For all warmwater fishes not mentioned above (including but not limited to sunfishes, bullheads, and yellow perch), the daily possession limit is 25 fish, exept for Ryker Lake. (See Conservation Regulations above). For alewife and blueback herring the possession limit is 35 fish in aggregate. See special regulations for the Delaware River and Greenwood Lake on Page 17.



#### A COOPERATIVE EFFORT OF THE MID-ATLANTIC SEA GRANT NETWORK

Zebra Mussel Alert

How to

Identify It

The barnacle-like zebra mussel poses a multibilliondollar threat to North America's industrial, agricultural and municipal water supplies, and it could become a costly nuisance for freshwater shipping, boating, fishing and clamming as well. First found in 1988 in the Great Lakes, this invader could become more widespread than the German carp and cause far more economic damage than the Mediterranean fruit fly.

Public assistance in reporting zebra mussel sight-ings at new locations is essential to help prevent its spread to other inland lakes and rivers!

Zebra mussels look like small clams with a yellowish. or brownish "D"-shaped shell, usually with alternating dark- and light-colored stripes (hence the name "rebra")

They can be up to two inches long, but most are under an inch. Zebra mussels usually grow in clusters containing numerous individuals (see photo) and are generally found in shallow (6-30 feet), algae-rich water.

 Zebra mussels are the ONLY freshwater mollusc that can firmly attach itself to solid objects-submerged rocks, dock pilings, boat hulls, water intake pipes, etc.

Note the date and precise location where the mussel What to Do or its shell(s) were found;

Thise the mussel with you (several, if possible) and store in rubbing alcohol (in any case, DON'T throw it back in the water), and

► IMMEDIATELY call Dr. Michael Weinstein, New Jersey Sea Grant headquarters, (732) 872-1300

© 1992 University of Wisconsin Sea Grant Institute

## 2001 Warmwater and Coolwater Freshwater Fishing Regulations

Season	Location	Minimum Size	Daily Limit
Jan.1 - April 14	Statewide	12"	5 Combined
r	(exceptions below)		
April 15 - June 15	Lunker Bass Lake	15"	3 Combined
Catch & Release Only	(Assunpike, Parvin,	15	3 Combined
(all waters)	Delaware Lakes)		
June 16, -2001	Conservation	15"	2 Combined
April 14, -2002	(Ryker Lake)		
	Splitrock Res	12"	3 Combined
	Boonton Res	15" (Smallmouth)	3 Combined
		12" (Largemouth)	
Northern Pike, Tiger M	lusky, Muskellunge		
	Statewide	24" Northern pike	2
	(exceptions below)	30" Tiger Musky &	2 Combined
		Muskellunge	
	Trophy Musky	40" Tiger Musky &	
Open Year Round	(Mountain & Echo Lake Res)	Muskellunge	
-			
	Conservation Regulation	36" Tiger Musky &	1 Combined
	(Lk Hopatcong, Monksville Res)	Muskellunge	
Chain Pickerel			
	Statewide	No minimum size	
Open Year Round	(exceptions below)		
-ron tour tound			
	Special Regulation	15"	5
	(Lk Hopatcong, Swartswood		
	Lake, Hammonton Lk)		
Walleye	·		
Jan. 1 - Feb 28			
March 1 Armil 20	Statewide	18"	0
March 1 - April 30	Statewide	10	3
Catch & Release Only			
May. 1 - Feb 28, 2002			
Striped Bass (freshwat	er only)		
	Statewide	Greater or equal to 24"	1
March 1 - Dec 31	(exceptions:Delaware River)	but less than 28"	
		28" or greater	1
Hybrid Striped Bass			
-	Statewide	16"	2
Open Year Round	(exceptions below)		
	Raritan River downstream	Greater or equal to 24"	1
March 1 - Dec 31	of Duke Island Park dam	but less than 28"	
		28" or greater	1
Shad (American & Hio	kory)		
Open Year Round	Statewide	No minimum size	6
Channel Catfish			
Open Year Round	Statewide	12"	5
-		16	5
Crappie (Black & Wh			
Open Year Round	Statewide	8"	10 Combined
Other Fish Species	(rock bass, white bass, whi	te perch, yellow perch, sunfish,	bullheads,
	white catfish, suckers, carp		
	-	-	25 Combined
Onen Veer Dound	Statewide	No minimum size	25 Combined
Open Year Round	(exceptions below)	Sunfish 7"	10 Combined
	Conservation Lake	Sunfish 7" Yellow Perch no min.size	10 Combined
	Ryker Lake		10
	nplete description of gear types		
Open Year Round (except trout	Statewide	No Minimun	35 Combined
	1 1	except 6" for Am. eel	
tocked waters, see page 10)		ns), blueback herring, golden shi	1 1 1 1 1 1 1 1 1 1 1 1 1 1 1 1 1 1 1 1





Daily permit required for fishing in Newark Watershed Conservation & Development Corp. waters **Call :** (973) 697-2850