# Route 57 Corridor Plan

### New Jersey DOT

## Route 57



# Route 57

- 21-mile long, two-lane, rural principal arterial
- Average daily traffic = 15,000
- Located in mainly rural, northwest,
  Warren County in the "Highlands" area

# History

County had requested corridor study
 NJDOT looking for opportunities for a new approach to rural corridors, advancing State Development and Redevelopment Plan

- New administration identified "Smart Growth" as a major policy initiative
- NJDOT determined no need for widening

# The corridor paradigm

- Rural areas preserve scenic values and open space, deter sprawl, limit traffic signals and curb cuts, maintain mobility
- Village areas promote selective development, invest in traffic calming and pedestrian improvements
- Towns promote redevelopment, invest in traffic calming and pedestrian improvements













# Phase I: \$1 million in FY03



## Phase I

- First purchase 80 acre site for \$500,000
- About 1/4 mile of Route 57 frontage
- Contains segment of Morris Canal route
- Owned by county, kept in agricultural production







#### BEATTYSTOWN HISTORIC DISTRICT -SETTLED 1750

EARLY FARMING, MILLING, MANUFACTURING & TRADING SETTLEMENT SITE OF REVOLUTIONARY WAR MARCH AND ENCAMPMENT 1777 VIS 193079 MINAR HERITE & HERITAGE COMMISSION

.....





### Traffic Calming



> Existing view Eastbound Approaching New Village

Proposed view Eastbound Approaching New Village

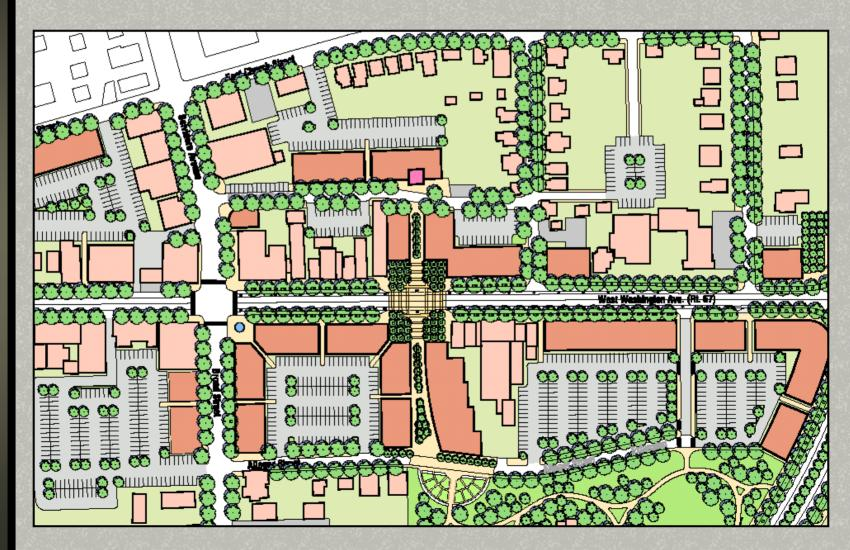












# Integrated Transportation and Land Use Plan: FY04

- Elements include:
  - Smart Growth
    - Toolkit for zoning and master plan changes
      - Billboards/signs
      - Coordinated plans throughout the corridor
    - Water quality Issues
    - Educate other municipalities on lessons learned here
  - Scenic Byway Designation

#### Purpose

- Further Rt. 57 Transportation
  Concept Development Study &
  Warren County Strategic Plan
- Avoid costly road widening
- Explore ways to integrate land use and transportation
- Enhance local goals for economic development & environmental preservation



### Outcomes

- Corridor Vision
- Demonstration Plans
  - Village/BoroughDevelopment
  - Rural Preservation & Design
- Implementation Toolkit
- Transportation Improvements
- Scenic Byway Information






How Will We Live? Community elements

Where Will We Live? Regional scenarios

How Will We Get There? Implementation





### Workshop One: What Would You Change?









### Workshop 2: Imagining Possible Futures

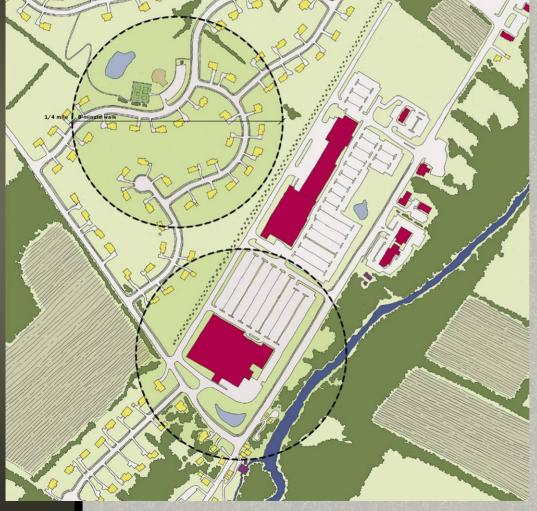








# New Highway Commercial & Suburban Residential







# **Old Highway Commercial**





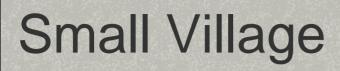


# Suburban Residential











#### **Demonstration Plan** Small Village

Asbury Broadwi

100

#### **Key Elements**

- 1- New Village Center
- 2- Neighborhood Infill

#### **Community Character Strategies**

- 3- Greenway/River Walk
- 4- Parks
- 5- Main Street Improvements
- 6- Historic Mill, Museum
- 7- Agricultural Lands Preserved

# **Demonstration Plan** Farm/Village Preservation



# **Key Elements**

- 1- Infill in Existing Neighborhood
- 2- New Neighborhood
- 3- Recreational Center

# **Community Character Strategies**

- 4- Farm Path
- 5- Scenic Pull-off/ Trailhead/Farm Stand
- 6- Scenic Intersection Preserved
- 7- Pedestrian Enhancements
- 8- Agricultural Lands Preserved
- 9- Context-Sensitive Bridge Design

# **Implementation Toolkit**

- Resources to aid the local planning process
- Designed to support implementation of Corridor Plan and Demonstration Plan concepts
- 17 brochures with information, suggested local applications, and funding sources



# **Design Guidelines for Future Development**

## **ROUTE 57 CORRIDOR PLAN IMPLEMENTATION TOOLKIT**

### DESIGN GUIDELINES

#### 2.a DOWNTOWN DEVELOPMENT GUIDELINES



Downtown areas are focal points for the larger region. They are characterized by a higher-intensity and mixture of land uses than surrounding areas. Mixed-use blocks oriented around a Main Street define the center of the downtown. The Main Street must be low-speed and pedestrian-friendly, creating a walkable environment between small shops, stores, and offices. Higher-density residential areas are encouraged within close walking distance to the Main Street.

#### EXAMPLE FEATURES

- 1 Main Street 2 Mixed-Use Buildings Framing Main Street 3 Greenway along River
- 4 High-Density Residential Blocks

#### 1. STREET LAYOUT & CONNECTIVITY

#### Street Types

Main Street, Neighborhood Street, Neighborhood Alley

The Main Street is the commercial center of Downtown and must be pedestrian-friendly, providing wide sidewalks, shadetrees, and safe crosswalks. For higher-density residential areas, alleys are recommercided to accomodate parking and service needs.

### Connectivity & Block Size

Because of the building density, small block sizes are appropriate in the Downtown ace, with commercial uses having the smallest blocks, gradually giving way to larger residential blocks. The tight network provides many routes for pedestrians, connects parting lots, and joins the residential and mixed-use areas.

#### 3. MIX OF USES

#### Types of Uses

Storefront Retail, Restaurant, Office, Service, Multi-Family Residential, Single-Family Residential

Downtown has the largest diversity of uses, combining retail and office in close connection to residential and other varied uses. This mixed use quality is important to the vibrance of downtown, creating an energized streetscape for residents, patrons, and workers.

#### 2. SITE DESIGN

Building Height & Setbacks 2-5 stories, 0-15' setbacks (20' for residential)

The failest buildings making up the Downlown Main Street provide a sense of spatial enclosure, creating an 'urban room' for pedsetrians. Setbacks should be minimized, with no setback along primary commercial streets.

#### Parking

On-Street, Surface, Residential, future potential for Structured

On-Street parking is encouraged along both commercial and residential streets. Surface parking should be placed to the rear of buildings, shielded from the sidewalk, and Main Street setting. As density increases over time through redevelopment, structured parking may become a feasible option.

#### 4. PARKS & OPEN SPACE

#### Integration of Open Spaces Town Square, Greenway, Recreational Park

Due to its development intensity, Downtown has limited opportunities for open space. A Town Square is the most appropriate type of open space and is encouraged to establish a public clude space at the center of Downtown. Greenways may provide connections to downtown from surrounding areas and flecreational Parks may be placed at the edge of Downtown to serve the commently at large.

#### 3.6 BUILDINGS & FRONTAGE TYPES

#### 4. SHOP FRONT

A shop front is intended to promote retail activity. The front building facade should be at or near the edge of the right-of-way Higher ground floor heights ensure a civic presence at street level. The ground floor often has large windows, drawing attention inward and allowing pedestrans to window shop. Awnings and signage may cantilever over the right-of-way.

#### 5. PORCH FRONT

A porch front is designed to promote social interaction between pedestrians and residents of individual houses without compromising the privacy of those same residents. It is typically found in American neighborhoods built between 1890 and 1940.



A residential yard uses a substantial building setback. The front yard created may be fenced or unfenced and should have similar landscaping to adjacent yards. With the deep setback as a buffer, a large lawrifront can be suitable for higher speed thoroughtares.

#### 7. RURAL RESIDENTIAL YARD

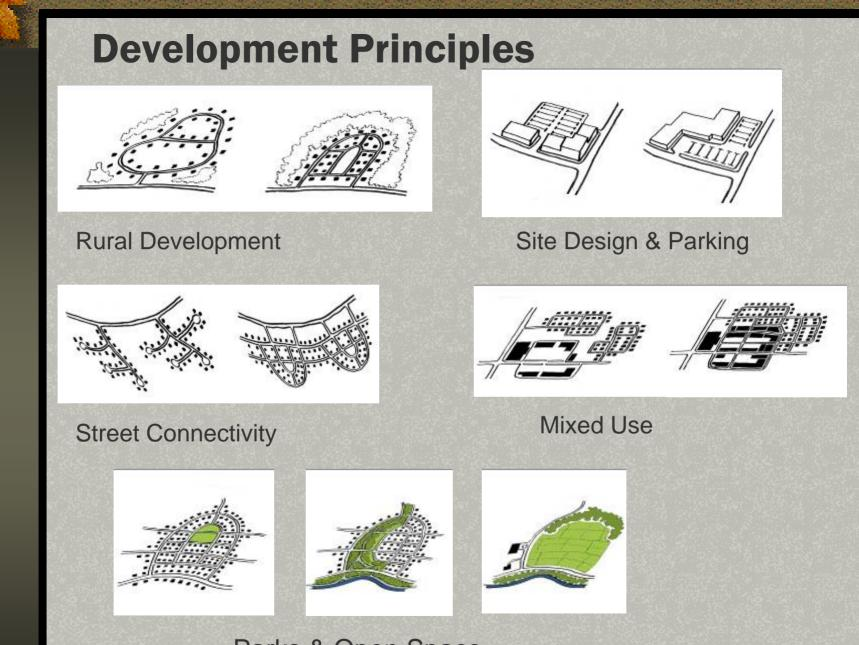
A rural residential yard is applicable in rural residential areas. To maintain rural character, homes and buildings are substantially setback from the roadway. Within scenic rural areas, the placement of residences should be sensitive to viewshelds and open spaces to preserve the rural experience along the roadway.











Parks & Open Space

# **Development Guidelines**



Downtown



**Commercial Center** 



Village Center



Neighborhood Center



Rural Neighborhood

# **Land Acquisition and Scenic Easements**

**Resources for Land** Preservation -NJDEP Green Acres -Warren County Office of Land Preservation -NJDA Planning **Incentive Grants** -Land Trusts



## LAND ACQUISITION & SCENIC EASEMENTS

The goal of protecting the scenic quality of Route 57 can be accomplished in a number of ways. Local master planning and conservation zoning may be used to steer future growth away from sensitive viewsheds. Design guidelines, such as those provided in this Toolkit, may be used to encourage compact community forms and attractive building types that harmonize with the surrounding landscape. Scenic overlay zoning may also help municipalities limit visual disturbances, by regulating such elements as building heights, parking, and commercial signs.

In some cases, certain views may be so highly valued by community residents that consideration can also be given to the outright acquisition of land for preservation purposes. Alternatively, landowners may be willing to grant scenic easements that protect views while allowing current activities to continue on a parcel

Public sector programs that may assist with the acquisition of specific parcels of land along Route 57 include NJDEP's Green Acres Program and Warren County's Department of Land Preservation. Private land trusts are another resource. Resources for acquiring preservation easements include the State Agriculture Development Committee's "Planning Incentive Grants" (PIGs), which target active farmland. Some of these programs require that the land in question be part of a municipal open space or farmland preservation plan.

### NJDEP GREEN ACRES

The mission of the New Jersey Department of Environmental Protection Green Acres Program is:

> "To achieve, in partnership with others, a system of interconnected open spaces, whose protection will preserve and enhance New Jersey's natural environment and its historic, scenic, and recreational resources for public use and enjoyment."

The Green Acres program seeks to acquire land that creates open space corridors by linking existing protected lands. Since its inception in 1961, the program has preserved more than 390,000 acres statewide. The program has also



The Great Swamp Watershed Association owns this 23-acre conservation area in Harding Township, Morris County.

helped to develop public parks and recreational areas.

The NJDEP Green Acres program provides funding assistance for the acquisition of municipal parks and recreation areas listed in the municipality's open space and recreation plan. Municipalities with a dedicated funding source for conservation and recreation purposes (such as funds from an open space tax) and an Open Space and Recreation Plan are eligible to receive Planning Incentive Grant monies, which cover up to 50% of land acquisition costs for a specific tract. Low-interest loans are also available for acquisition of open space for conservation as well as recreation.

### NJDOT/WARREN COUNTY PARTNERSHIP

Warren County has been actively seeking to preserve open space around the historic Morris Canal, which roughly parallels Route 57. Through a partnership between NJDOT and the County, a limited amount of funding has been made available for strategic acquisition of scenic parcels in the Route 57 corridor. NJDOT sponsored a viewshed study to determine priorities for this initiative. The first purchase under the partnership was an 80 acre site in Franklin and Greenwich Townships. The parcel contains a segment of the original Morris Canal route, approximately 0.3 miles in length. The parcel will be kept in agricultural production.







## STATE SCENIC BYWAY DESIGNATION

Heritage Conservancy, with the support of the New Jersey Department of Transportation (NJDOT), has initiated an effort to assist the municipalities along Route 57 in pursuing a potential scenic byway designation for the highway. The Scenic Byway initiative would complement other planning, conservation and economic development initiatives already underway in the corridor. The proposed byway would be composed of the entire section of Route 57 between Hackettstown and Phillipsburg.


#### What is a Scenic Byway?

A Scenic Byway is a transportation route which is adjacent to or travels through an area that has particular scenic, historic, cultural, or recreational qualities.

The National Scenic Byway Program was authorized under the Intermodal Surface Transportation Efficiency Act (ISTEA) of 1991, and reauthorized by the 1998 Transportation Efficiency Act for the 21st Century (TEA-21) and the 2005 Safe, Accountable, Flexible, and Efficient Transportation Equity Act (SAFETEA-LU). Under the federal program, the U.S. Secretary of Transportation recognizes certain roads as national Scenic Byways or All American Roads, based on their intrinsic qualities. The Federal Highway Administration's program



Route 57 offers extraordinary views of the rural landscape of Warren County.



This is a sample of the official NJDOT road signs that have been placed along designated State Scenic Byways.

guidance for the National Scenic Byways Program states thatfor a corridor to qualify as a scenic bywayit must possess one or more of the following six intrinsic qualities: scenic, natural, historic, cultural, archaeological, and recreational.

New Jersey has a complementary State Scenic Byway Program that was beginn in 1996 and is administered by the NJDOT, NJ Department of Environmental Protection (DEP), NJ Commerce Office of Travel and Tourism, and NJ Office of Smart Growth (OSG). Several corridors have been designated as State Scenic Byways, including the Delaware River Scenic Byway (along Route 29 from Trenton to Frenchtown) and the Millstone Valley Byway (25-miles between Kingston and Millstone).

What Are the Benefits of Designation?

- Recognition
- Increased Tourism
- Technical Assistance
- Planning for Scenic Protection and Managed Growth
- Consideration for Financial Assistance

• Concurrent study in progress to explore designating Rt. 57 as a State Scenic Byway

• Would provide opportunities for funding, tourism promotion and scenic preservation

# **Farm Support Services**

### **ROUTE 57 CORRIDOR PLAN IMPLEMENTATION TOOLKIT**

information

### FARM SUPPORT SERVICES



primary instrument of production, it is important to retain the land base by identifying and prioritizing key parcels for preservation. Through its Strategic Targeting Project, the state is working with counties to develop a more strategic approach to farmland preservation efforts among all levels of government. This coordinated approach will improve preservation efforts and guide decision making across a wide variety of programs, agencies, and committees, and ultimately enhance the agriculture industry. On the local level, municipalities are encouraged to employ planning techniques that accommodate growth in rural areas while retaining productive agricultural lands. Land use planning tools that support these goals include: Agriculture Friendly Zoning, Clustering, Density Transfer, Lot Size Averaging, Transfer of Development Rights (TDR), County Participation in Subdivision Review, Planned Unit Developments (PUDs), and Local Development Ordinance Reform.<sup>2</sup>

#### AGRICULTURE SMART GROWTH TOOL KIT

The NIDA created this tool kit as an online resource for those looking to implement the objectives outlined in NJDA's Agriculture Smart Growth Plan. The tool kit aims to inform local officials, businesses, and citizens in those efforts, and is divided into several sections:

- Farmland Preservation
- Innovative Conservation Planning
- Economic Development
- Natural Resource Conservation
- Agricultural Industry Sustainability

The tool kit can be found on the NJDA's website, and contains many links to internal and external sources of

### http://www.state.ni.us/agriculture/toolkit.htm

#### NEW JERSEY'S RIGHT TO FARM ACT.

Although many people like the idea of living near a farm, once they move in they often discover that rural character means more than pretty open spaces and traditional, small-town values. Farm vehicles, activities, noise, and even odors may be considered by some to be an undesirable neighbor. As such, these conflicts are a principal concern to many farmers. New Jersey's Right to Farm Act provides eligible farmers who operate responsibly with protection from overly restrictive municipal ordinances, and public and private nuisance actions. The Act, the strongest in the nation, provides increased protection to those farmers who operate in accordance with agricultural management practices that. have been adopted by the State Agriculture Development Committee.

#### AGRICULTURE AND RURAL DEVELOPMENT SERVICES (A&RDS)

The A&RDS is a program run by the NJDA that intends to provide information and guidance for those in the agricultural industry. The program does not provide grant funding or loan programs, but serves strictly as a source for outreach and the technical exchange of information. Areas where the A&RDS provides information includes:

- Farm Building Construction Code Regulations
- Federal and State Motor Vehicle Policies Agricultural Tax Guidance
- Technical Assistance with Recycling Programs
- Renewable Energy Technical Guidance

#### AGRI-TOURISM DEVELOPMENT STRATEGIES

The NJDA Division of Marketing and Development offers assistance to organizations and municipalities which aim to take advantage of local and regional





Olde Lafayette Village Farmers' Market

The Sussex County Farmers' Marketing Association sponsors a weekly farmers' market in Lafavette Township. All items sold at the market are grown and processed within Sussex County, and conform to Jersey Fresh Quality Standards. The mission of the Sussex County Farmers' Marketing Association "includes fostering growth throughout the agriculture community of Sussex County and northern New Jersey and assuring the integrity of the products offered through the direct-marketing concept." Communities along Route 57 may wish to consider this example as a model for

#### Washington Borough Farmer's Market

The Washington Business Improvement District (BID) will host its 3rd Annual Farmer June 23rd, 2006. This Market showcases Warren County area farms and farm proc located near the intersections of Routes 57 and 31. For more information, contact the 689-4800

http://www.washingtonbid.org

agricultural-related attractions. Jersey Fresh matching grants can be used by organizations to help produce and promote local festivals, markets, events or outreach programs

#### FARM LINK PROGRAM

The New Jersey Farm Link Program is offered by NJDA to provide a venue to link prospective farmers with landowners seeking farmers, and vice versa. The program can serve farm owners that are looking to sell. their land, as well as those simply looking to lease their land.

#### (Endnotes)

NEW JERSEY DEPARTMENT OF TRANSPORTATION

Agriculture, November 2003, p 48

Agricultural Smart Growth Plan for New Jersey, NJ Department of Agriculture, November 2003, p 12 Agricultural Smart Growth Plan for New Jersey, NJ Department of Agriculture, November 2003, pp 15, 20-27 Agricultural Smart Growth Plan for New Jersey, NJ Department of





- NJDA programs for farmland preservation
- Marketing and planning support

# **Tourism Support**

- Potential to serve
  niche markets
  - Heritage &
    Cultural Tourism
  - Ecotourism & Nature-Based Tourism
- Resources include Skylands of New Jersey

## Route 57 Corredor PLAN

The Route 57 Corridor is situated in a region of New Jersey that is home to an unrivaled collection of natural, cultural, and historic resources. Warren County already draws tourists with its year-round opportunities for outdoor recreation, antiques shopping, and visits to farms stands, historical sites, golf courses, and theatre. Tourism and lifestyle experts have noted an increasing trend among Americans to travel to "authentic" places where they can experience the beauty of the natural environment - places where they can still discover the "real America" without having to travel too far from home. By exploring a few new programs and policies, the towns and businesses along the Route 57 corridor will be able to capitalize on the economic and community benefits of place-based tourism while sharing with others the unique and extraordinary features of the landscape and preserving a sense of place.

Stories Across America: Opportunities for Rural Tourism is a publication of the Rural Information Center of the U.S. Department of Agriculture that tells the story of successful tourismprograms that have been developed in small towns and rural regions across the country. In describing what makes certain programs successful, the publication notes,

> "These rural communities rely on their most important resources —their people, culture, history, and natural resources. They have found ways to create linkages that tie attractions and visitor services together into a comprehensive visitor experience. Most of these projects involve careful planning, incremental changes, and gradual growth designed to respect local resources and values."

These opportunities exist today along the Route 57



tourism

work

corridor. Efforts should be directed toward creating a greater awareness of the resources, i m p r o v i n g access to them, and developing s t r a t e g i e s that enable

nature, dining, and lodging interests together in complementary ways.

## TOURISM SUPPORT

#### HERITAGE AND CULTURAL TOURISM

According to Cultural Tourism in the United States, a white paper written in 1995 by the White House Conference on Travel and Tourism, cultural and heritage tourism can be defined

as "travel directed toward experiencing the arts, heritage, and special character of a place. America's rich heritage and culture, rooted in our history, our creativity, and our diverse population, provides visitors to our communities

with a wide variety of cultural opportunities, including museums, historic sites, dance, music, theater, book



Children's events cater to locals and tourists. Here, participants in a children's fishing derby learn about that the fish used to stock ponds were raised at the lacketstown State Fish Hatchery. (Picture courtesy of the NUDEP Division of Fish and Wildlife).

and other festivals, historic buildings, arts and crafts fairs, neighborhoods, and landscapes." In 2005 the U.S. Cultural & Heritage Tourism Summit convened to develop a national 5-year strategy to expand this type of tourism. According to A Position Paper on Cultural & Heritage Tourism in the United States, which resulted from the summit, this type of authentic, place-based tourism is one of the fastest growing segments of the travel industry:

- 81% of the 146.4 million U.S. adults who took a trip of 50 miles or more from home in the past year can be considered cultural and heritage tourists.
- Historic/cultural travel volume increased by 13% between 1996 and 2002.
   Compared to other travelers, heritage/cultural tourists are tend to spendmore money and are more
- tourists are tend to spend more money and are more likely to stay in a hotel, motel, or bed and breakfast.

Additionally, the National Trust for Historic Preservation has developed comprehensive guidance on heritage tourism, including several publications and case studies to encourage communities to begin assessing their own potential for heritage tourism. The Trust lists five guiding principles for successful and sustainable heritage tourism:



# **Historic Preservation/Restoration**

Many sites along the corridor are listed on the National and State Registers of Historic Places

• Funds available from federal, state, & private sources for preservation efforts

• Ties in with economic development and heritage tourism goals



The National Historic Preservation Act of 1966 defines historic preservation as "the protection, rehabilitation, restoration, and reconstruction of districts, sites, buildings, structures, and objects significant in American history, architecture, archaeology, or culture." Historic preservationis a diverse field motivated by several factors, including a desire to protect our cultural heritage and sites of significant architectural and cultural value, a desire to develop more efficient community planning, and a desire to bring economic benefits to a community.

The National Register of Historic Places is the official list of significant historic sites in the country that have been deemed worthy of preservation. Created by the National Historic Preservation Act of 1966, it is administered by the National Park Service, under the Department of the Interior. National designation honors and acknowledges the significance of a property to its community, the State, and the Nation. To be eligible for listing, properties generally need to be at least 50 years old and considered of exceptional importance. The New Jersey Register of Historic Places Act of 1970 created the State Register. It is closely modeled on the National Register and has the same criteria. Currently, there are 51 National Historic Landmarks on the New Jersey Register, which is administered by the NI State Historic Preservation Office (NJSHPO), within the NJ Dept of Environmental Protection (NJDEP). More information can be found www.state.ni.us/dep/hpo/

There are four basic criteria by which sites are evaluated when being considered for the National Register:

A. Associated with events that have made a significant contribution to the broad patterns of our history. Examples near the corridor include: <u>Oxford Funce</u> (which operated continuously from 1743 to 1788, the longest of any Colonial fumace) and the <u>Oxford Industrial Historic District</u> (Oxford Township); <u>Hackettstown Iron and Manufacturing Company's Warren Furnace</u> (Hackettstown); and the <u>Morris Canal</u> (several municipalities).

B. Associated with the lives of persons significant in our past. Examples near the corridor include: <u>John Roseberry Homestead</u>, the 18<sup>th</sup> century home of a Revolutionary War patriot and one of Phillipsburg's

## HISTORIC PRESERVATION



Mansfield Township is home to the Port Murray Historic District (above) and the Beattystown Historic District (below) which are both listed on the National and State Registers as examples of 18th and 19th century vemacular architecture.

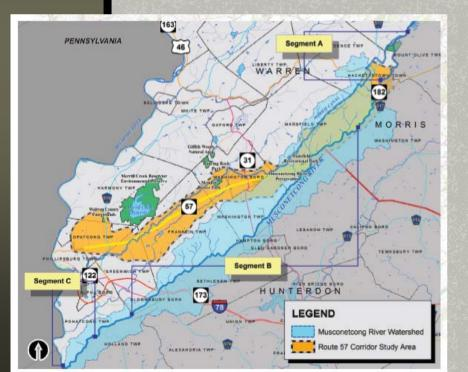


earliest and most influential settlers (Phillipsburg).

C. Embody the distinctive characteristics of a type, period, or method of construction, or that represent the work of a master, or that possess high artistic values, or that represent a significant and distinguishable entity whose components may lack individual distinction. Examples near the corridor include: the <u>Clarendon</u> Hotel, which dates to 1878 (Hackettstown); <u>Miller</u> <u>Farmstead</u>, with a 19<sup>th</sup> century triple-arches stone bridge (Mansfield Township); <u>Seigle Homestead</u>, the only surviving two-story log structure in Warren County (Pohatcong Township); <u>Seav Hall</u> at Centenary College, an example of Beaux Arts Classicism (Hackettstown);

# **Musconetcong River Management Plan**

- Ongoing effort led by Musconetcong Watershed Assoc.
- Goals closely linked with those of Scenic Byway & Corridor Study





### MUSCONETCONG RIVER MANAGEMENT PLAN

As the Route 57 communities and Warren County move forward with land use, transportation, and scenic preservation initiatives for the corridoz, it will be important to coordinateefforts with other related planning initiatives in the region. One of these is the Musconetcong River Management Plan, prepared in April 2003 by the Musconetcong Advisory Committee, Musconetcong Watershed Association, Heritage Conservancy, and the National Park Service. The River Management Plan proposes a strategy for managing the Musconetcong River and its associated natural resource values.

The Planwas created as part of an ongoing effort to evaluate the Musconetcomg River for inclusion in the National Wild and Scenic River System. If the National Wild and Scenic Rivers Act is amended by Congress to include the Musconetcong River, the river will become one of eight NPS "Partnership" Wild and Scenic Rivers. The NPS will not own land within the designated wild and scenic corridor, but will act as a partner with local landowners and government in collectively managing the river.

#### THE MUSCONETCONG RIVER

The 43-mile long Musconetcong River, a portion of which forms the border between Hunterdon and Warren Counties, drains a 158 square mile watershed area in northern New Jersey and is a major tributary of the Delaware River. Recognizing the value of the rich natural and cultural resources of the Musconetcong River Valley, concerned citizens drew attention to the needs of the river in 1991. By 1997, eighteen of the nineteen municipalities along the Musconetcong petitioned the National Park Service (NPS) to determine the river's eligibility for designation under the National Wild and Scenic Rivers program. The process that these communities, the Musconetcong Watershed Association, and other partner organizations have followed over the past 15 years, speaks to the importance of protecting water quality, scenic vistas, and public access to the Musconetcong.

#### WILD AND SCENIC RIVERS

The National Wild and Scenic River System permanently preserves selected rivers or river segments in their free"The genesis for this legislation was a community effort to preserve the river. New Jersey is already the most densely populated state in the union and growing exurbs continue to decrease the state's remaining wild spaces. While this legislation would not freeze development, it would work to preserve the existing character of the river, a character of nural beauty and recreational enjoyment."

Congressman Scott Garrett (New Jersey's 5th District)

flowing condition (i.e. without dams, levees, or other development) and makes selected waterways eligible for millions of dollars in federal preservation support. The Wild and Scenic Rivers Act was passed in 1968 and has since been amended to include 163 rivers or river segments across the country. Other designated Wild and Scenic Rivers in New Jersey are the Great Egg River, Maurice River, and the Lower and Middle Delaware River (from Warren to Burlington County).

○ NEW JERSEY DEPARTMENT OF TRANSPORTATION

# • December 2005 - Bill passed Senate

• Expected to be passed by House early 2006


# **Spot Transportation Improvements**

• NJDOT has a number of projects in the pipeline.

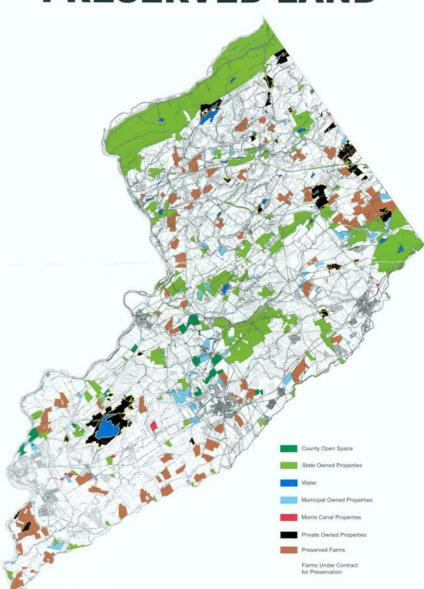
-Intersection improvements -Traffic Calming measures

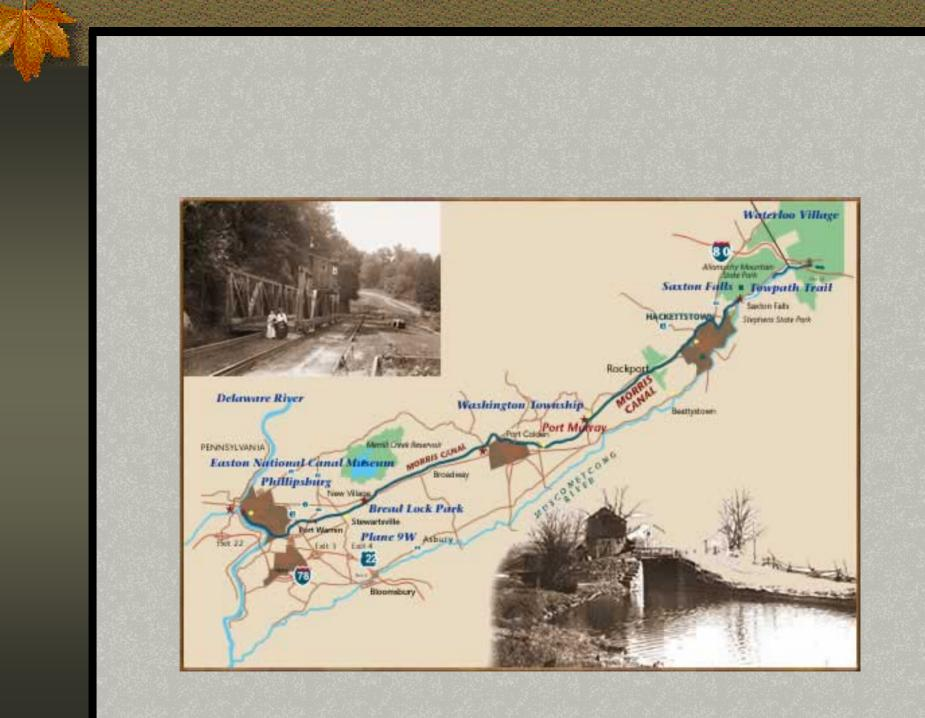
- Context Sensitive Design approach
- Gateway Project → designed to calm traffic & enhance village identity

## SPOT TRANSPORTATION IMPROVEMENTS



# WARREN COUNTY PRESERVED LAND





# **National Park Service**

National Park Service U.S. Department of the Interior



### Musconetcong River Wild and Scenic River Study

#### Home

Wild and Scenic Rivers Overview

Partnership Wild & Scenic Rivers

Sudbury, Assabet and Concord Rivers

Great Egg Harbor River

Farmington River

Lower Delaware

Maurice River

River

Overview The Musconetcong River is located in the northwestern Highlands region of New Jersey. The river flows 42 miles southwesterly, from Lake Hopatcong to the Delaware River, and is just 50 miles from the New York and Philadelphia metropolitan areas.

A bill (HR 3902) to designate the Musconetcong River into the National Wild

and Scenic River System was introduced by Rep. Scott Garrett (NJ/5th) and

Co-Sponsored by Reps. Rodney Frelinghuysen (NJ/11th) and Mike Ferguson

In 1997, 18 of 19 Musconetcong River municipalities petitioned the National Park Service to determine the Musconetcong river's eligibility for National Wild and Scenic River designation. The formal study, involving the Musconetcong Advisory Committee, local governments and local landowners, began in 1999 and took five years to complete.

Download the Musconetcong River Management Plan in pdf (0.7mb)

White Clay Creek Partnership Wild and Scenic River Studies The Musconetcong Advisory Committee, with the assistance of the Park Service, developed the Musconetcong River Management Plan in April, 2003. Not long after, 13 of 14 riverside municipalities voted to support the management plan and the designation of the river into the National Wild and

Scenic River System.

Ger Reader

**Current Status** 

(NJ/7th) on March 4, 2004.

Taunton and Eightmile River

Musconetcong River

Upper New River

Economic Impact Study

A Northeast Regional Office Program


Marie Rust, Regional Director updated 8-9-04 Historical The Plenge site, a Paleo-Indian archeological site that dates back 12,000 years, is on the banks of the Musconetcong River. Historic sites and hamlets like the Miller Farmstead and Stone Bridge, Waterloo Village, Asbury, Bloomsbury, Beattystown and the New Hampton Pony Pratt Truss Bridge can be found along the Musconetcong River as well.

#### Scenic

There are 5,045 acres of parks in the watershed, with hundreds of acres of park land along the Musconetcong River itself. The river valley provides for views of mature forests, farmlands and historic villages.

#### Recreational

With many of its tributaries being trout production streams, the Musconetcong River is one of the finest trout fishing streams in New Jersey. At periods of higher flows, the river is also an excellent padding river. There are miles of hiking trails, particularly in the upper end of the corridor at





MUSCONETCONG RIVER NATIONAL WILD AND SCENIC RIVERS STUDY

## MUSCONETCONG RIVER NATIONAL WILD AND SCENIC RIVERS STUDY



# RIVER MANAGEMENT PLAN

Prepared by: Musconetcong Advisory Committee Musconetcong Watershed Association Heritage Conservancy National Park Service Farmland and Open Space Preservation

About 15 percent of the Musconetcong River watershed's 100,864 acres are permanently preserved as open space or farmland. Most of these 'green acres' border the river or are within the one-quarter mile corridor of the wild and scenic plan area.

The most active acquisition agencies have been the New Jersey Department of Environmental Protection Green Acres Program (about 10,660 acres), county and state farmland preservation programs (about 2,419 acres, 1,340 of this in Warren County), and the Hunterdon County Parks Program (about 1,150 acres).

Within the last several years, however, municipalities have become an increasingly active partner. As of December 2000, 12 of the 26 municipalities in the Musconetcong Watersheh had enacted special taxes for open space acquisition. Eleven of those municipalities are within the National Wild and Scenic Rivers study area, bordering the river. In the watershed, there are 204 acres of municipally owned open space. Municipalities with open space plans and dedicated funding can apply to the state Green Acres Program for Planning Incentive Grants that average about \$500,000 and can be replenished as the money is spent.



Three of the four counties along the river have their own open space or parks programs. In Warren and Morris counties, these programs are funded by a dedicated tax, in Hunterdon, they are funded through capital expenditures.

All four of the counties have farmland preservation programs, although Sussex County's program emphasizes areas outside the Musconetcong Watershed. State funds support the farmland preservation programs in Hunterdon, Warren and Morris, with the counties providing a 20 to 40


Agricultural Valley

percent match on each easement purchase. Warren's 1,340 preserved acres are in 10 farms, all of them on or near the river. Hunterdon has 467 acres in seven farms in the watershed, with one 135-acre farm directly on the river. Morris has preserved five farms containing 612 acres, all immediately on the river. Warren is aggressively pursuing more farms next to or near the riverside clusters. All farms within the preservation program are required to have conservation plans to control erosion and runoff.

The active participation of municipalities and counties and of the Musconetcong Watershed Association and other citizens groups has helped make the Musconetcong corridor a high-ranking state preservation priority. The ultimate goal of the State Green Acres Program in the Musconetcong corridor is to establish a greenway along the entire length of the river. The most recent legislation signed in April 2001 allocated an additional

27

April 2003



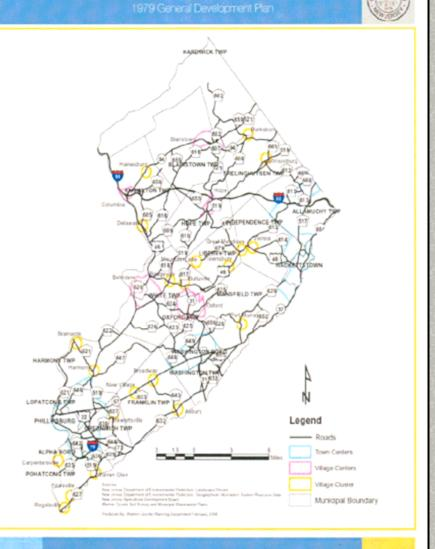
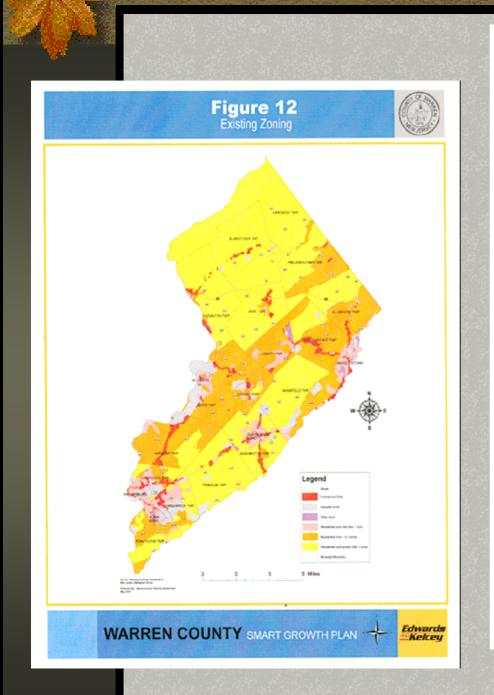


Figure 16

WARREN COUNTY SMART GROWTH PLAN

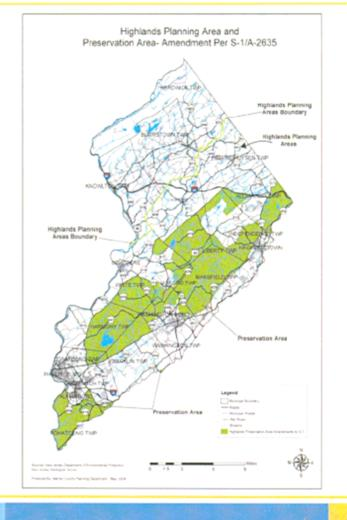
Edwards Kelcey



## Figure 19

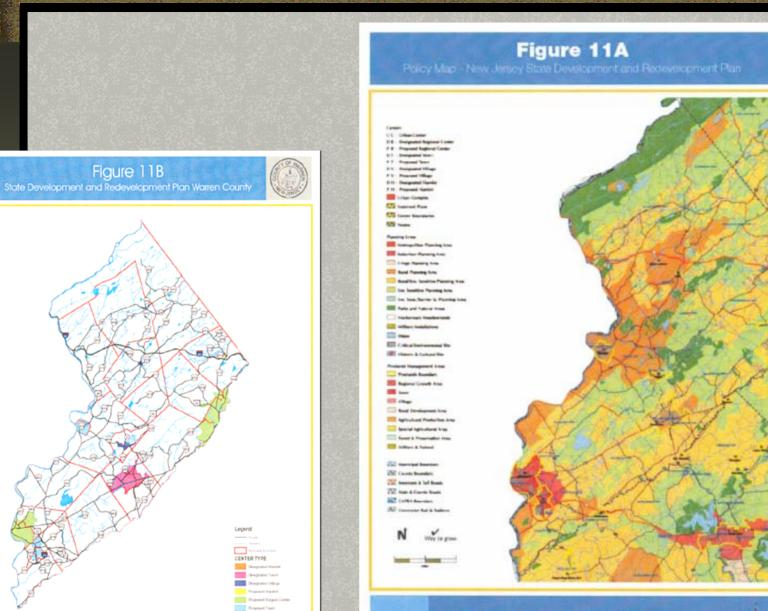
### Highlands Planning Area and Preservation Area





### WARREN COUNTY SMART GROWTH PLAN +

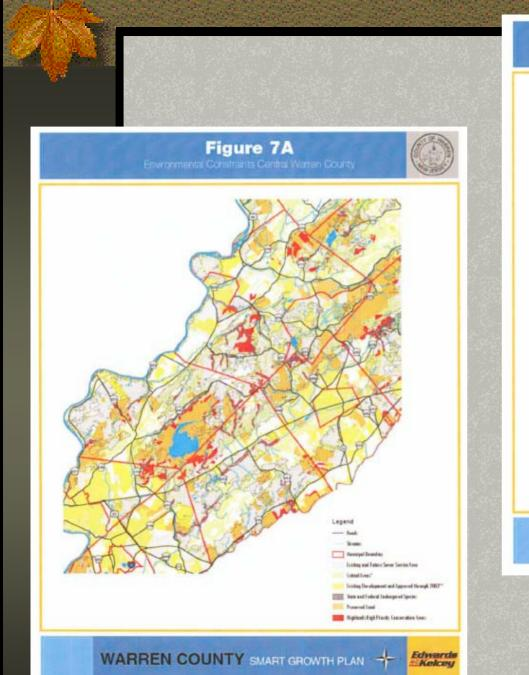
Edwards Kelcey

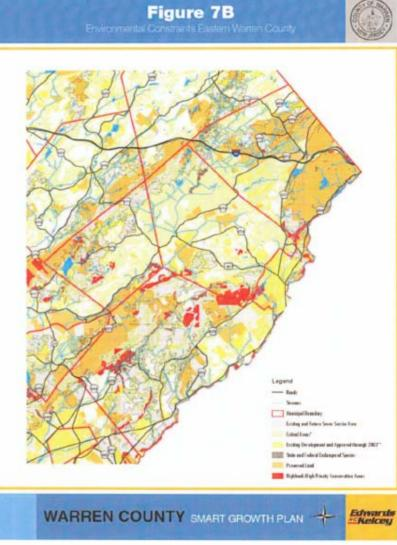


WARREN COUNTY SMART GROWTH PLAN

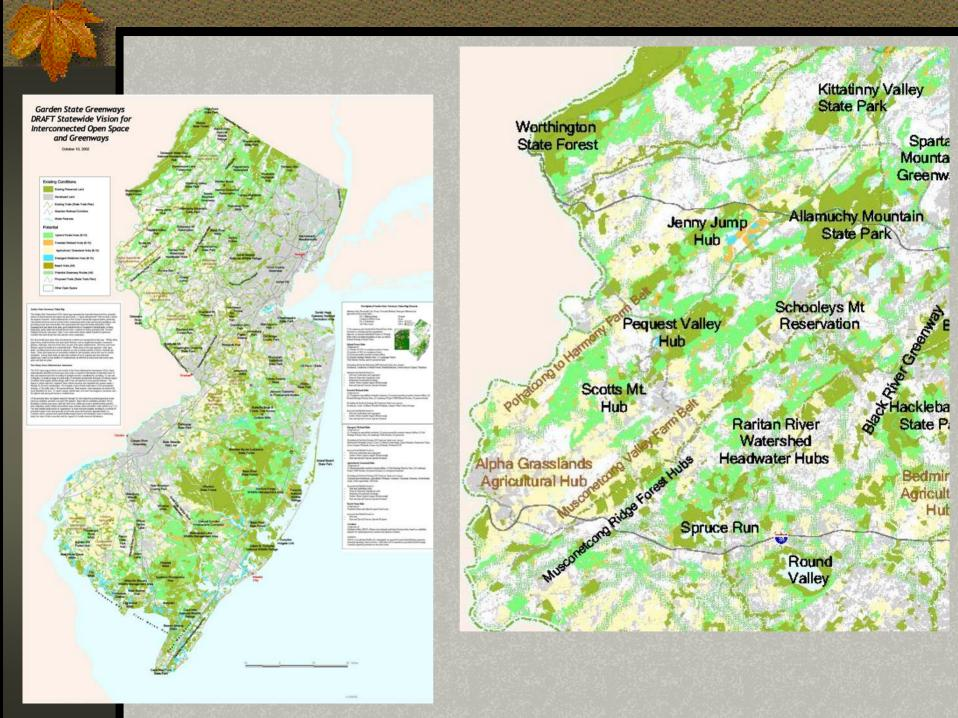
WARREN COUNTY SMART GROWTH PLAN

Edwards Kelcey





15.65



### Highlands TDR Program Objectives

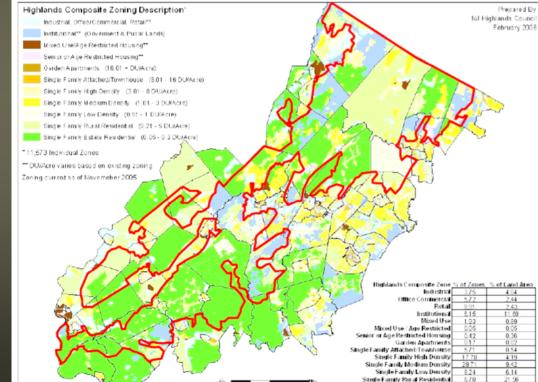
- Preservation of ecologically, agriculturally, historically or culturally important lands of the Highlands Region
- Ensure landowner equity for those properties impacted by Highlands Act



Single Family Estate Residential

4.76





### Highlands Regional Master Plan



# Lessons Learned

Other Corridors in NJ's Rural and Environmentally Sensitive Planning Areas?

