









COMPARISON MAP


The Comparison Map details:

- 190 miles of proposed routes
- 10 miles of proposed routes **not** included on the USGS Topographic Maps
- 200 miles of routes removed for natural and historic resource concerns
- 120 miles of misidentified routes

Yellow routes are proposed for visiting vehicle use. Yellow routes with black dots were not included on the USGS Topographic Maps, but added for visiting vehicle use. Brown routes were removed due to natural or historic resource concern, based on the natural & historic resource data. Various colored misidentified routes were initially removed from the USGS Topographic Maps, each color represents why the route was not considered for vehicle use. Examples of misidentified routes are shown below.







Former Agriculture - Near Carranza Rd

Illegal Trail - Near Chew Rd

Fire Control Line - Near Maple Island Rd

