## Delaware River Basin Commission

FFMP Implementation
Performance
Release Year 2016
June 1, 2016 – May 31, 2017



July 2017







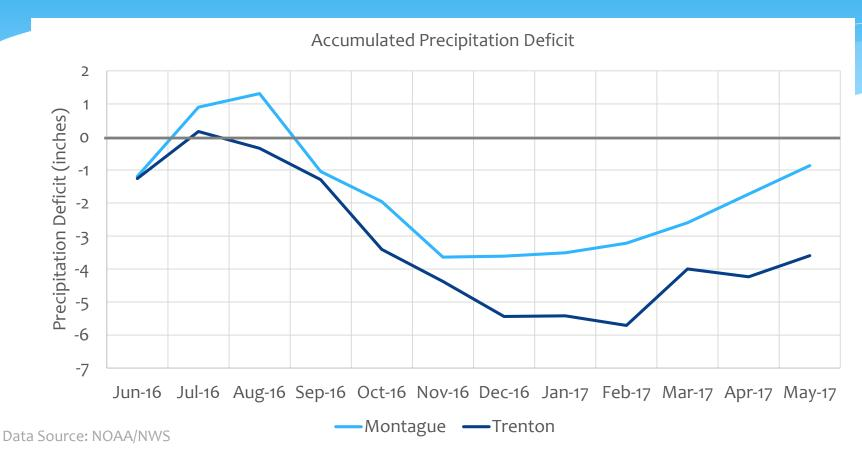


## FFMP Performance Goals

- \* Manage droughts
- \* Maintain flow objectives
- \* Provide enhanced conservation releases
- \* Maintain desirable tailwater temperatures
- \* Minimize spills using the Conditional Seasonal Storage Objective (CSSO)



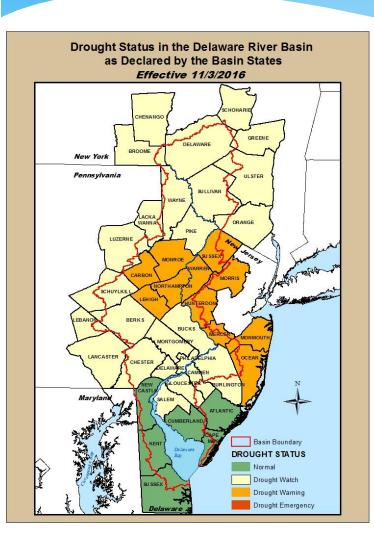
## Precipitation Deficit



Except for the summer, the basin experienced a precipitation deficit for most of the 2016-2017 release season.



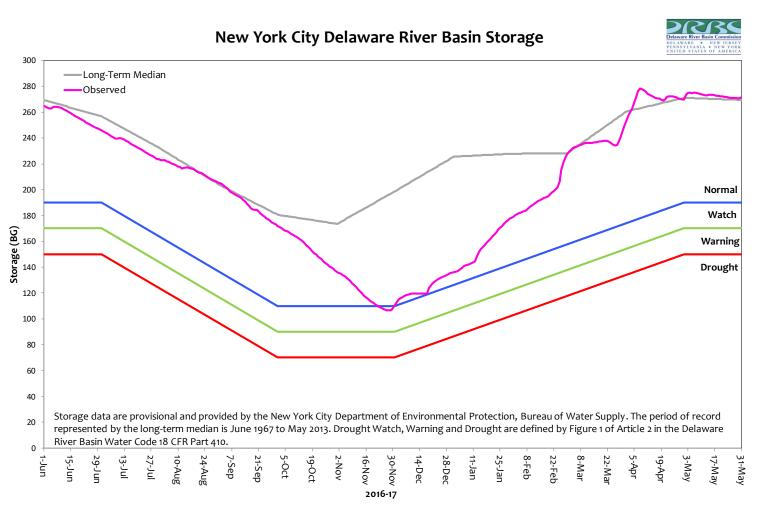
## **Drought Conditions**



- \* July 15: NYS Statewide Drought Watch
- \* **July 25:** NJ Drought Watch for Sussex, Warren, Hunterdon, Mercer, and Morris Counties
- \* August 2: PA Drought Watch for Berks, Carbon, Lehigh, Northampton, Schuylkill and Lebanon Counties
- September 6: PA Drought Watch for Chester, Delaware and Philadelphia Counties
- October 5: NJ Drought Watch for Burlington, Camden, Gloucester, Monmouth, Ocean and Salem Counties
- \* October 21: NJ Drought Warning for Sussex, Warren, Hunterdon, Mercer, and Morris Counties
- \* November 3: PA Drought Warning for Carbon, Lehigh, Northampton; Drought Watch for Bucks, Luzerne, Lackawanna, Lancaster, Montgomery, Pike and Wayne Counties
- November 23: <u>DRBC</u> Drought Operations
- \* January 18: <u>DRBC</u> Normal Operations
- \* **February 5:** Normal Conservation Releases



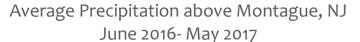
## Combined NYC Storage

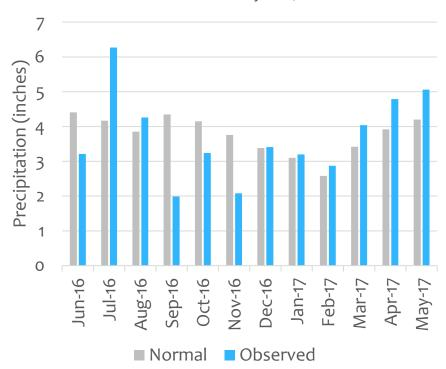




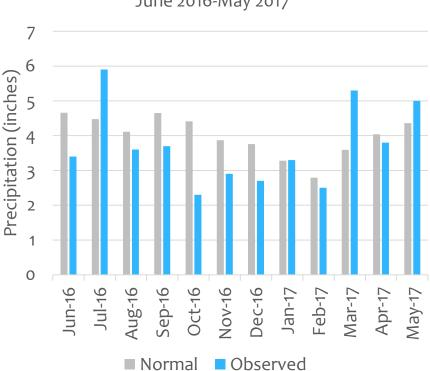


Climate





Average Precipitation above Trenton, NJ June 2016-May 2017



Data Source: NOAA/NWS

Below normal precipitation in September, October and November resulted in drought conditions and initiation of drought operations on November 23. Normal precipitation in December and January resulted in the return to normal operations on January 18 and normal conservation releases on February 5.



## Flow Objectives

#### Water Released from NYC Reservoirs to meet Flow Objectives (MG)

Montague	Trenton*
66,676	5,768

<sup>\* 320</sup> MG of IERQ water was used for thermal

# Water Released From Lower Basin Reservoirs to Meet Trenton Flow Objective (MG)

Beltzville	Blue Marsh
5,181	3,601

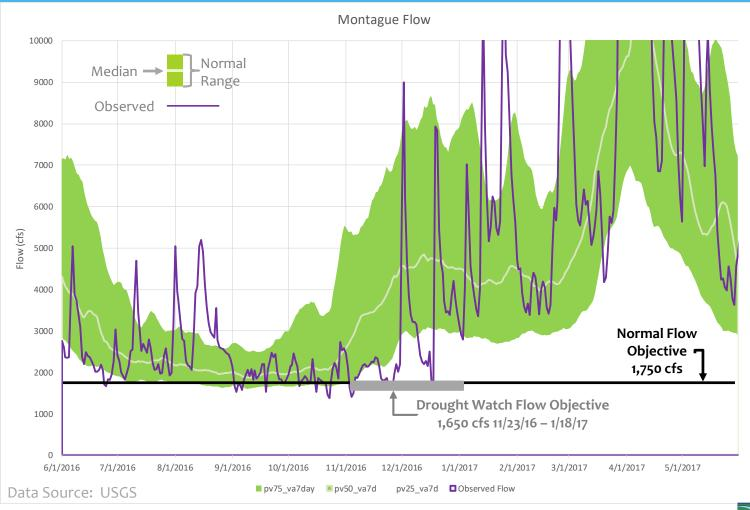
Water from DRBC Water Supply Storage

Flow Objectives were reduced from November 23, 2016 through January 18, 2017 as the result of DRBC drought operations. Misses were due to high precipitation predictions that did not materialize and cancellation of scheduled hydropower generation.

More water would have been needed from the NYC Reservoirs to meet the Montague Flow Objective had it not been for 10BG of water, released for maintenance, from Lake Wallenpaupack in September and October of 2017

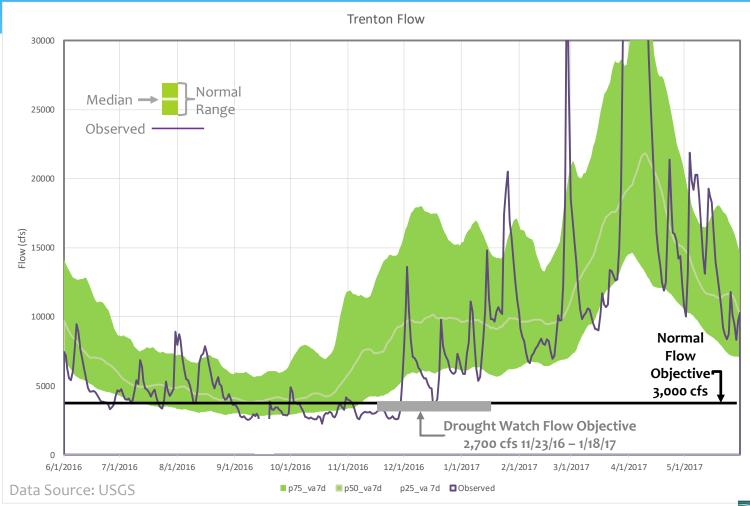


## Montague Flow





### **Trenton Flow**







### Diversions

#### Monthly Average Daily Diversion (June 1, 2016 - May 31, 2017)

New York	New Jersey
504 mgd	76.8 mgd

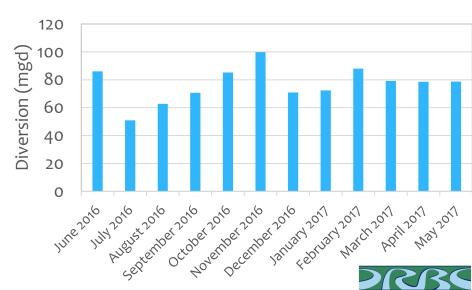
#### New York

NYC Monthly Average Diversion

#### 

#### **New Jersey**

NJ Diversion through Delaware and Raritan Canal



UNITED STATES OF AMERICA

### **Conservation Releases**

#### **Volume of Conservation Releases (MG)**

	FFMP 2016-2017	REV1	Multiple of Revision 1	FFMP 2015-2016
Cannonsville	82,510	19,291	4.3	86,196
Pepacton	33,152	11,555	2.9	37,855
Neversink	18,194	7,708	2.4	22,267

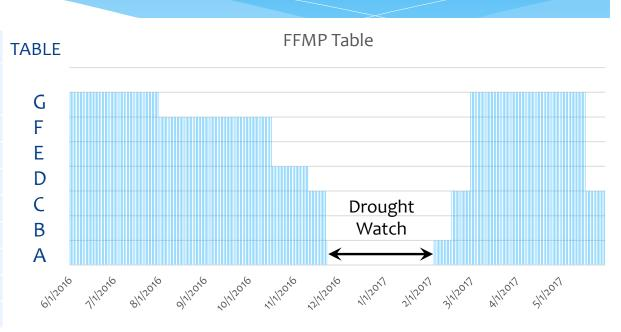
Values are the conservation releases required by the FFMP Tables **only.** All or a portion of the flow may have been used for meeting the Montague Flow Objective.

The conservation releases were less than those during the previous FFMP (2015-2016) because due to dry hydrologic conditions in the summer and fall there was less forecast available water. However, the conservation releases were still much greater than those that would have been provided by under Revision 1

Raw Data Source: NYC Compiled by DRBC

## Release Tables

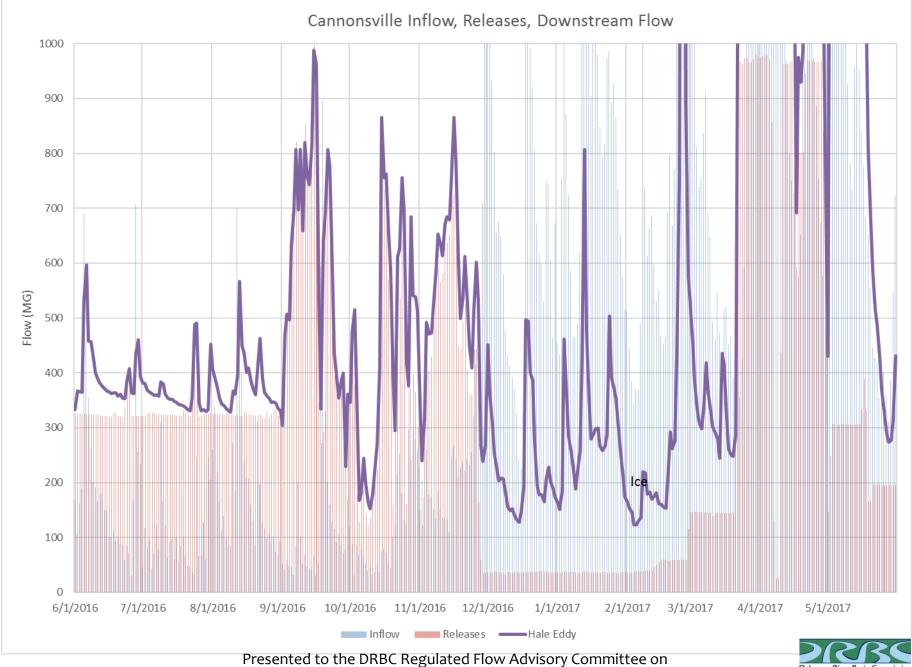
Release Tables				
FFMP	Number of			
Table	Days	Percent		
G	140	38		
F	77	21		
Е	0	0		
D	25	7		
C	38	10		
В	0	0		
Α	13	4		
Watch (L <sub>3</sub> )	72	20		



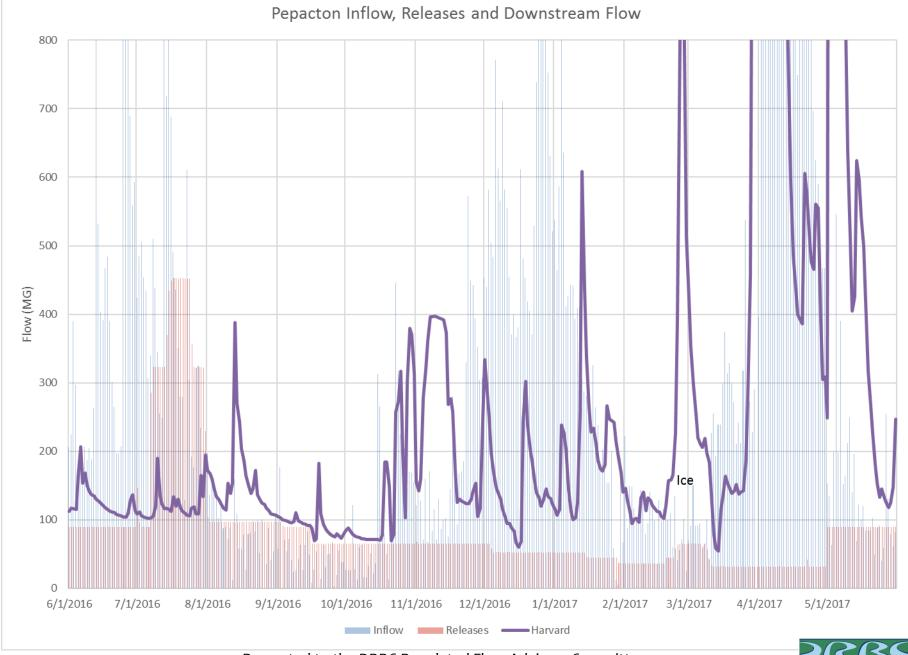
Despite drought conditions during the late fall and early winter, conservation releases were at Table 4C or greater for 280 days (77 percent of the year) and Table 4G for 140 days (38 percent of the year).



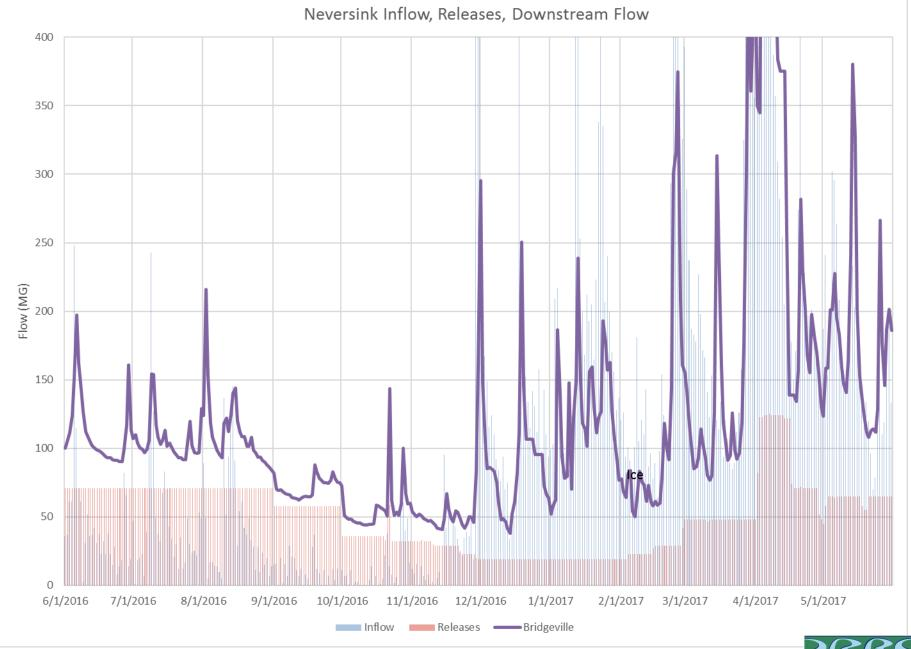




UNITED STATES OF AMERICA









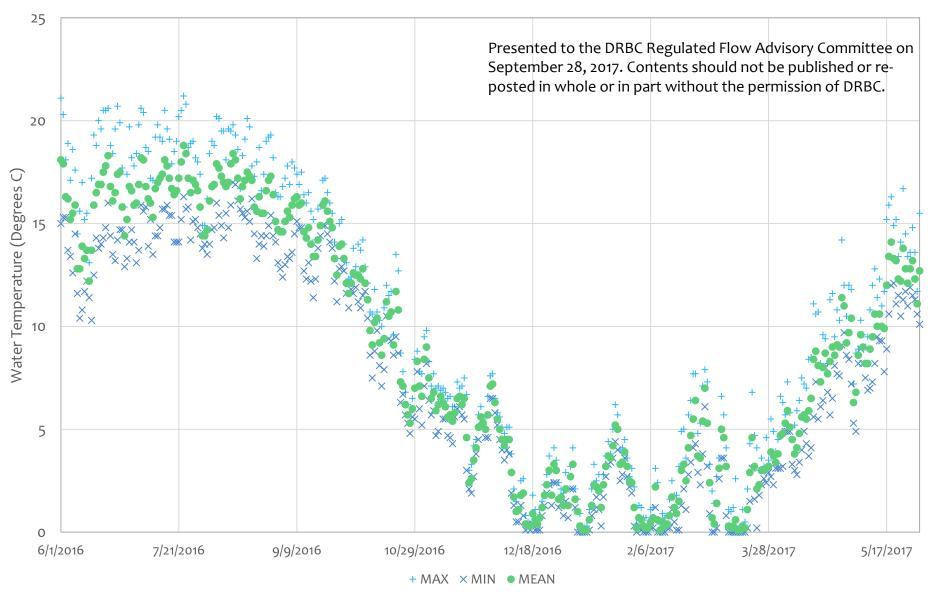
Presented to the DRBC Regulated Flow Advisory Committee on September 28, 2017. Contents should not be published or re-posted in whole or in part without the permission of DRBC. **Habitat Protection** (Temperature) **DELAWARE COUNTY** Neversink Reservoir Cannonsville Pepacton Reservoir Reservoir Wesz Woodbourne SULLIVAN COUNTY Harvard Corbett Bridgeville Hale Eddy **East Branch** Fishs Eddy Hancock Lordville **GOALS for Excellent Habitat: Coldwater Ecosystem Protection Level** For non-drought years; Includes flow & water temperature. Summer temperatures typically Excellent less than 20C Good Moderate Rare exceedances of > 24C Minimal

#### Temperature: West Branch Delaware River at Hale Eddy, NY



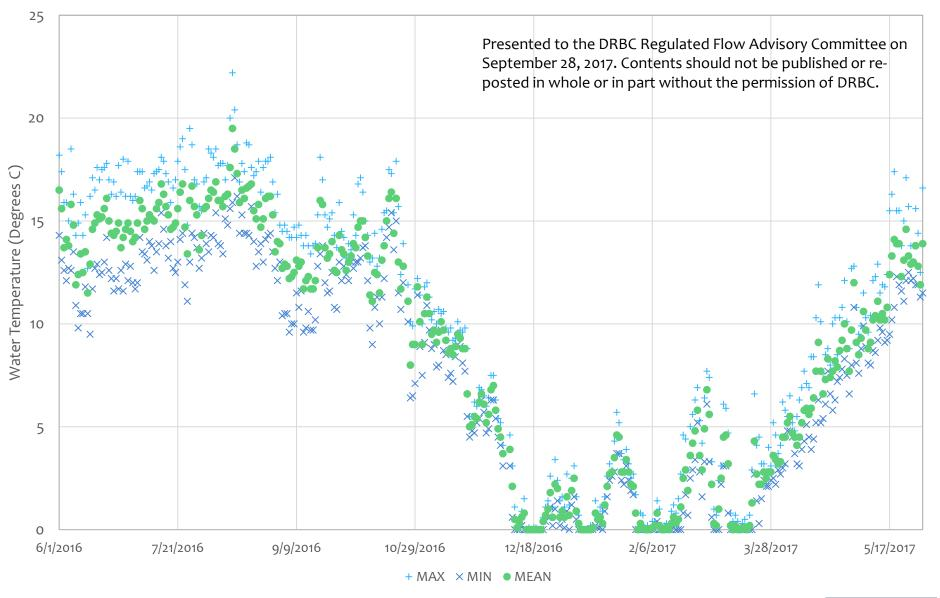


#### Temperature: East Branch Delaware River at Harvard, NY



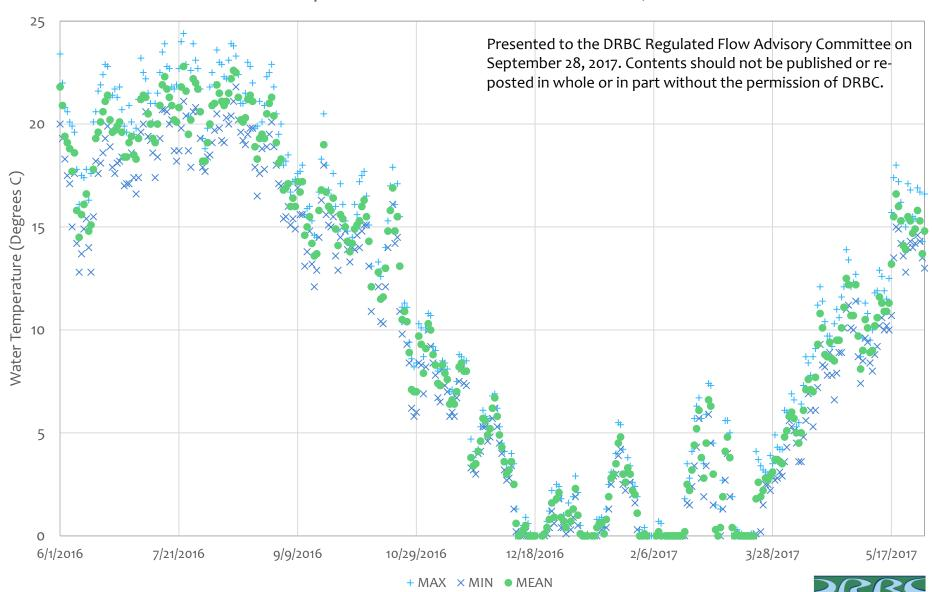


#### Temperature: West Branch Delaware River at Hancock, NY

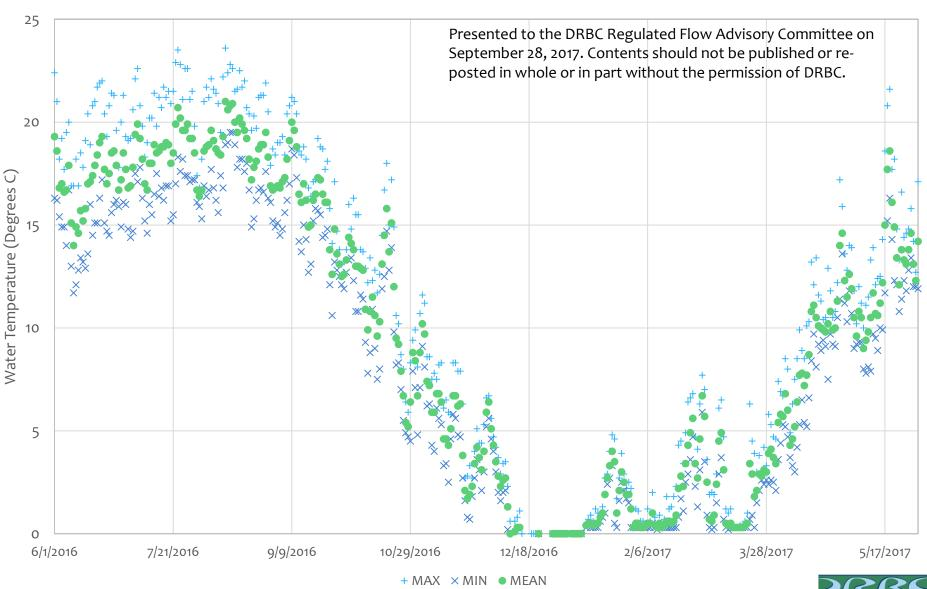




#### Temperature: Delaware River at Lordville, NY



#### Temperature: Neversink River at Bridgeville, NY



## Temperature

#### **GOALS for Excellent Habitat:**

Summer temperatures typically less than 20C Rare exceedances of > 24C

	Exceedances of 24C		Exceedances of 20C	
Locations	Days the Maximum Temperature was above 24C	Days the Average Temperature was above 24C	Days the Maximum Temperature was above 20C	Days the Average Temperature was above 20C
Hale Eddy	0	0	0	0
Harvard	0	0	16	0
Hancock	0	0	2	0
Lordville	1	0	75	51
Bridgeville	0	0	65	7

## New York Temperature Rankings June - October

Presented to the DRBC Regulated Flow Advisory Committee on September 28, 2017. Contents should not be published or re-posted in whole or in part without the permission of DRBC.

#### 2015 – last release season

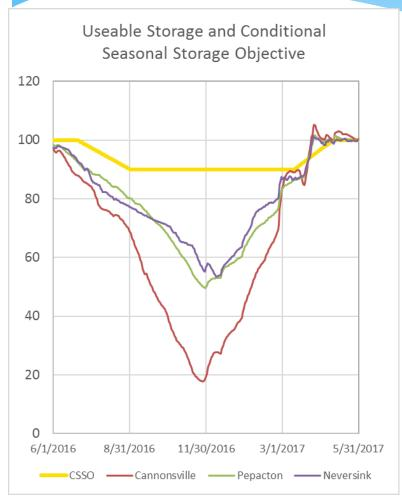
PERIOD	AVG TEMP	20 <sup>TH</sup> CENTURY AVERAGE	DEPARTURE	RANK	WARMEST/COOLEST SINCE	RECORD
hum Oct 2015	62.2°F	60.9°F	1.3°F	99 <sup>th</sup> Coolest	Coolest since: 2014	1992
Jun - Oct 2015 5-month period	(16.8°C)	(16.1°C)	(0.7°C)	24th Warmest	Warmest since: 2012	2005
	Ties: 1906					

#### 2016 – this release season

PERIOD	AVG TEMP	20 <sup>TH</sup> CENTURY AVERAGE	DEPARTURE	RANK	WARMEST/COOLEST SINCE	RECORD	
Jun - Oct 2016	63.7°F	60.9°F	2.8°F	119 <sup>th</sup> Coolest	Coolest since: 2015	1992	
5-month period	(17.6°C)	(16.1°C)	- L	(1.5°C)	4th Warmest	Warmest since: 2005	2005

Record Coolest Bottom 1/10 Bottom 1/3 Normal Top 1/3 Top 1/10 Record Warmest

## not be published or re-posted in whole or in part without the permission of DRBC. Discharge/Spill Mitigation



	Spill Volume (MG)	Dates	Days	
Cannonsville	32,444	April-May	57	
Pepacton	18,988	April-May*	41	
Neversink	3,513	April-May*	23	
* Intermittent				

	L1 Discharge Mitigation Releases (MG)	Number of Days Above Conditional Seasonal Storage Objective
Cannonsville	44,808	61
Pepacton	16,524	54
Neversink	6,216	35



Raw Data Source: NYC. Summarized by DRBC

## Summary

- \* Dry conditions in the basin resulted in drought operations for 72 days (November 23, 2016 February 5, 2017)
- Montague and Trenton flow objectives were met within operational constraints (weather forecasts, power generation)
- \* Despite drought conditions, conservation releases were at Table 4C or greater for 77% of the time and Table 4G for 38% of the time.
- \* Temperature goals met for tailwaters (no exceedances of 24C except 1 day at Lordville).
- \* Storage was below the Conditional Seasonal Storage Objective (CSSO) for 83 percent of the year.

## Presentation Available on DRBC's Website:

http://www.nj.gov/drbc/programs/flow/FFMP\_PerformanceRpts.html

