
Delaware River Basin Commission

Our Shared Waters Campaign

Briefing to WMAC October 22, 2019





Presented to an advisory committee of the DRBC on October 22, 2019. Contents should not be published or re-posted in whole or in part without permission of DRBC.

It all Started with...



"Hey. Isn't about time for the State of the Basin Report? Would you like some help with that?"



Goal

■ Educate the public about the Basin's role in supporting critical resource needs for drinking water, water supply, clean water, water efficiency, healthy watersheds, water-based economic activities and recreational opportunities for the four-state region.

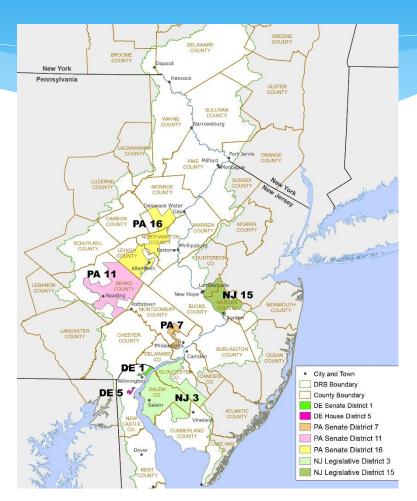


Audiences

- Primary Audiences
 Residents of the Basin:
 - 22 to 40+
 - Have children through high school
 - High school graduates with some college
 - Vote
 - Active on social media
 - View web as regular source of media, online shopping and banking

And

Communities of Color and Social Justice





Program Research

- Online Discussion Group (17 participants from DE, NJ and PA)
 - Measure familiarity with the Delaware River, as well as the Delaware River Basis
 - Analyze perceptions of the different threats to the basin's waters.
 - Gauge interest in participation in efforts to protect the basin's waters.
 - Evaluate different communications that may guide our outreach program.
- Phone Survey (602 respondents in DE, NJ and PA)
 - 15 minutes (+/-) for each survey
 - "Dig" deeper into what people think about the basin's waters.
 - Determine willingness to get involved in helping improve the waters, and why.





The State of the Basin From DRBC's Perspective

STATE OF THE BASIN 2019







portion of a river basin can affect downstream waters and water users.

in parts of Delaware, New Jersey, New York and this critical resource is to be restored and preserved Pennsylvania. The Delaware River is 330miles long, it for future generations. begins in New York State and flows to the Atlantic Ocean. From about Trenton, NJ downstream to where it opens to the Atlantic Ocean, the river is influenced each day by the movement of the tide. The Delaware River is fed by 216 smaller rivers, canals, creeks and streams that we know of as our local waterways. About 8.3 million people live within the Basin watershed shared by the four states," and an even greater number, 13.3 million people, rely on the Delaware River Basin for their drinking water.

Beyond providing a source for drinking water and public water supply, the Delaware River Basin is a vital and valuable ecological, recreational and economic resource. The Basin is home to aquatic, animal and plant life balanced within a delicate ecosystem that is vulnerable to even small changes in water quality. Millions of people both local and from afar visit the Basin each year to fish, hunt, paddle, recreate and enjoy nature in many ways. The health of our Delaware River Basin waters plays a central role in the quality of life that all Basin residents are able to enjoy.

lands that drain to rivers, streams and creeks. A river (DRBC), supported by numerous stakeholders and basin is a combined regional group of watersheds that all drain and flow to a major river. The availability of Basin." This report is a look at the health of the Delaware water and the protection of water quality are shared responsibilities, since activities and impacts in any factors as: water availability, water quality, climate change, and land cover. The Delaware River is much cleaner than it has been in past decades, and DRBC with many others is invested in sustaining the impro-The Delaware River Basin covers 13,530 square miles we have achieved. But there is still work to be done if



T.U.S. Cermus ACS data for 2014.

THE STATE OF THE BASIN 2019: A LOOK AT OUR SHARED WATERS


But...

- "State of Our Basin"
 - Is a mouthful
 - Abbreviates is SOOB, which just sounds strange
- We wanted the effort not to be seen as a DRBC program
 - Good thing, because the public doesn't really know DRBC
 - Most people are unfamiliar with the term "basin"



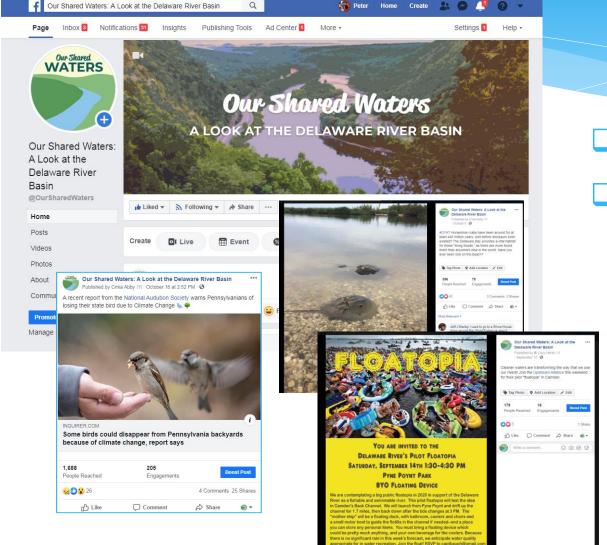
So...

Research indicated that, of several brainstormed program names,
 Our Shared Waters had the most positive reaction.





OSW Online – Overview Facebook



- OurSharedWaters
- ☐ 1,854 Followers
 - ☐ Women 56%
 - Men 43%



Our Shared Waters

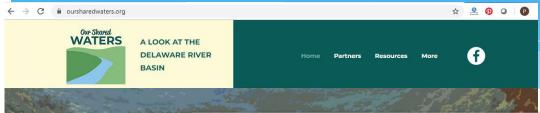
Tactical Components: Online


- Facebook page established(@OurSharedWaters)
 - 1,868 Followers (as of 10/22)
 - Content calendar developed.
 - Business cards to hand out at events.





OSW Online – Overview OurShareWaters.org













VATER RESEARCH CENTER





Tookany/Tacony-Frankford



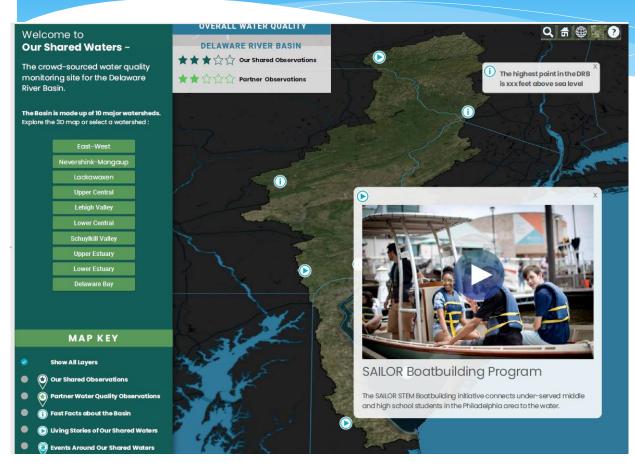
Community Events

There are great opportunities for education, recreation, and community clean-ups along our waterways. Find out more about upcoming events from our partners by scrolling through the calendar below.

	◆ OCTOBER 2019 ►				Timezone: GMT -04:00	
SUNDAY	MONDAY	TUESDAY	WEDNES	THURSDAY	FRIDAY	SATURDAY
29	30	1	2	3	4	5
6	7	8 6:00pm Yo	9	10 5:00pm Ex	11	FLOW Exhi Wine Tasti
13	14	15 7:30am 201	16 6:30pm Pu	17	18 Imagine a 6:30pm Ha	Saturday V 9:00am Co
20	21	22	23 Imagine a	24	25	26 4:15pm Gh
27 Afternoon	28	29	30	31	1	2 4:00pm Ba
3	4	5	6:00pm Sci	7	8	9



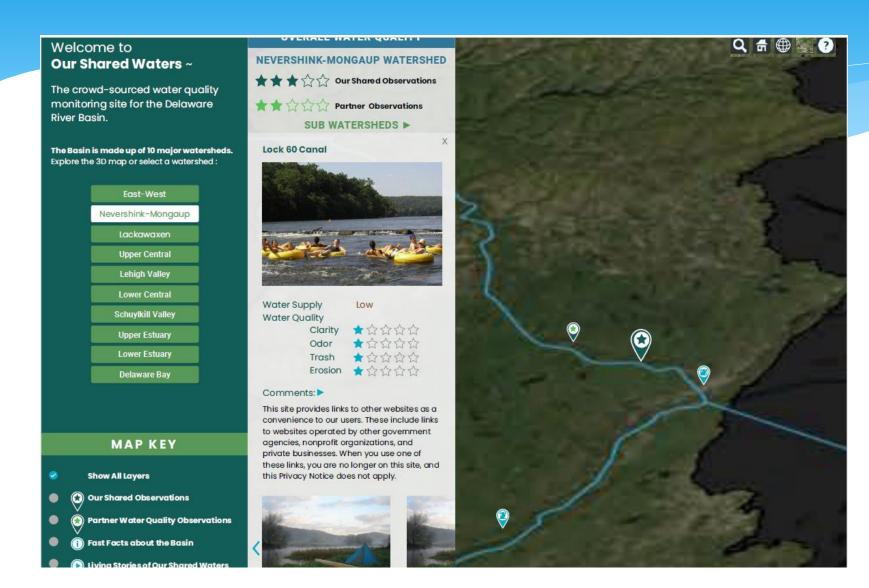
OSW Online - Overview



- ☐Online, interactive & 3D depiction of Basin
- ☐ Crowdsourced Grading on:
 - Water Supply
 - Water Quality
 - Aquatic Life
 - Recreation
- ☐ Participant input on:
 - Websites
 - Calendar Events
 - Social Media/Photos



"Like YELP for the Basin!"



Part of the Crowd in Crowdsourcing

































POCONO HERITAGE





































rethink energy n j.org









































Community Events

- □ Target Areas (usually)
- ☐ Standard 'Fests' (e.g., Coast Day)
- Organizational Events (e.g. PDE Walk in Wilmington)
- List to be developed by interns
- Booth
- Supported with social media and digital advertising







Community Events





Community Events







UNITED STATES OF AMERICA

☐3D Thermoplastic Basin Map

- * Size: 26.7"X53"
- Scale: 1:340,000 (1" = 5 miles)
- Municipal labels included
- Easily transported
- * Additional maps from mold available
 - * Mounted/framed: \$400
 - * Unmounted/unframed: \$150



Tactical Plan: Experiential

- Opportunities for target audiences to experience the water
 - AJ Meerwald
 - Splash Floating Classroom
 - Delaware Sojourn Scholarships
 - Fishing Lessons
 - Shad Year of Young Seining
 - Flying with LightHawk
 - Others?







Thank You

QUESTIONS? How may we work together?

