




2009 Annual Report



New Jersey Highlands Water Protection and Planning Council

March 31, 2010

State of New Jersey



CHRIS CHRISTIE

Governor

Highlands Water Protection and Planning Council 100 North Road (Route 513) Chester, New Jersey 07930-2322 (908) 879-6737 (908) 879-4205 (fax) www.highlands.state.nj.us



JACK SCHRIER
Acting Chairman

EILEEN SWAN

Executive Director



A Message from the Acting Chairman and Executive Director

Dear Friend of the New Jersey Highlands:

It is with great pleasure that we present to you the New Jersey Highlands Water Protection and Planning Council's Annual Report for 2009.

This year marked an important transition in the history of the New Jersey Highlands, as the Highlands Council switched its focus from creating the Highlands Regional Master Plan to working with municipalities and counties to implement that Plan. To that end, the Highlands Council oversaw a \$7.5 million grant program to fund activities of the municipalities and counties that are conforming to the Regional Master Plan. These grants will ensure that local government is not burdened with the cost of paying to conform to the Highlands Regional Master Plan. Conformance to the Regional Master Plan will benefit not only residents of the Highlands Region, but also the more than 5 million New Jerseyans who rely on this region for their public drinking water supply.

The primary accomplishment of the Highlands Council in 2009 was meeting the 15-month deadline, established by the Highlands Act, for municipalities and counties to file plan conformance documents for lands in the Preservation Area. The Highlands Council accomplished this goal by working in partnership with local government through the use of grants, draft documents, and technical information. Local government officials and planning professionals frequently met with the Highlands Council to discuss the conformance process. Fifty municipalities representing 95 percent of the Preservation Area filed plan conformance documents by this deadline. In addition, 23 of those municipalities also filed documents to conform for lands in the Planning Area. Four municipalities with lands solely in the Planning Area also have filed to conform, and two Planning Area municipalities submitted petition documents and are considering formally petitioning the Highlands Council.

Another major accomplishment in 2009 was the first meeting of the Highlands Development Credit Bank and the launching of the Transfer of Development Rights program in the Highlands Region, a key component of the Highlands Council's effort to ensure landowner equity for those affected by the Highlands Act. In November, 2009, the Highlands Council launched the <u>Highlands Development Credit Estimator</u>. Using this tool, found on the Highlands Council website, residential property owners can see a range of how many credits their property may be entitled to receive if they enroll in the Transfer of Development Rights program.

Additional accomplishments by the Highlands Council in 2009 include:

The Highlands Council led and approved two Highlands Act Exemptions for utilities in 2009: Public Service Electric & Gas's proposed Susquehanna-Roseland 500-kV Transmission Line Project and Tennessee Gas Pipeline Company's 300 Project. As part of its application, each company agreed to a comprehensive mitigation plan to protect the resources of the Highlands Region in both the Planning Area and the Preservation Area under the standards set by the Highlands Regional Master Plan.

- The Highlands Council created two new grant programs in 2009: The Plan Conformance Grant Program, a \$7.5 million program which offsets the costs of conforming to the Highlands Regional Master Plan; and the Water Use and Conservation Management Grant Program, a \$1 million program that will assist communities to address water deficit areas.
- The Highlands Council partnered with 74 Highlands Council municipalities to prepare Highlands Municipal Build-Out Reports. The reports are a capacity-based, parcel-level analysis of a municipality's potential for development if that municipality conforms to the Highlands Regional Master Plan. Even if that municipality chooses not to conform, the Highlands Municipal Build-Out Report will be an invaluable tool for municipal master plans, affordable housing plans, and waste water and water supply plans. The Highlands Council also partnered with 56 municipalities on Housing Element & Fair Share Plans and Municipal Environmental Resource Inventories as part of the Plan Conformance process.
- The Council held 10 public meetings in 2009 to discuss and resolve a variety of issues concerning completion and implementation of the Plan, and the Highlands Development Credit Bank held seven public meetings in 2009. All meetings held throughout the year provided opportunities for input from State agency representatives and the public. Audio recordings of every meeting are available on the website.
- In its ongoing commitment to transparency in government, the Council staff attended more than 50 public meetings in Highlands municipalities to present information about the Regional Master Plan, plan conformance, and grants programs available through the Highlands Council, and to answer questions from local officials and members of the public. The Highlands Council also held several information sessions for elected officials and planning professionals at the Highlands Council office to provide information about the Plan Conformance process. Feedback was sought and incorporated into the process.
- The Highlands Council, in a continuing effort to coordinate its activities with other state agencies, provided guidance to Highlands Region municipalities regarding the Council on Affordable Housing. On August 12, 2009, COAH granted a six-month extension for the submission of petition for substantive certification to June 8, 2010. Fifty-one Highlands municipalities have been granted this extension.
- ➤ The Highlands Council added two new members in 2009 Mayor Robert F. Holtaway of Bedminster and Councilman Michael Francis of Hopatcong.

Implementation of the Highlands Regional Master Plan will fulfill the vision and mandate of the Highlands Act. Through the Regional Master Plan, the Highlands Council can protect the source of drinking water for more than half the residents of the state as well as preserve the unique character of the Highlands Region.

Sincerely,

Jack Schrier, Acting Chairman New Jersey Highlands Council

Eileen Swan, Executive Director New Jersey Highlands Council



Table of Contents

Highlands Water Protection and Planning Council	1
Highlands Overview	2
2009: The Year in Review	3
Plan Conformance	3
Grant Programs	7
Transfer of Development Rights Program	
Legislative Initiatives	8
PSE&G, Tennessee Gas Highlands Act Exemptions Approved	8
New Members	9
Transparency and Outreach	. 10
Looking Ahead	. 10
2009 Financial Report	. 11



Highlands Water Protection and Planning Council

Acting Chairman Jack Schrier

Mendham Township, Morris County Morris County Freeholder Councilman, Mendham Township

Treasurer William Cogger

Chester Township, Morris County Mayor, Chester Township

Kurt Alstede

Chester Township, Morris County Founder, Alstede Farms

Tracy Carluccio

East Amwell, Hunterdon County Deputy Director, Delaware Riverkeeper Network

Michael Francis

Hopatcong Borough, Sussex County Councilman, Hopatcong Borough

Robert Holtaway

Bedminster Township, Somerset County Mayor, Bedminster Township

Janice Kovach

Clinton Town, Hunterdon County Former Councilmember, Clinton Town

Mimi Letts

Parsippany- Troy Hills, Morris County Former Mayor, Parsippany-Troy Hills

Carl J. Richko

West Milford Township, Passaic County Former Mayor, West Milford Township

Glen Vetrano

Hampton Township, Sussex County Former Sussex County Freeholder

James A. Visioli

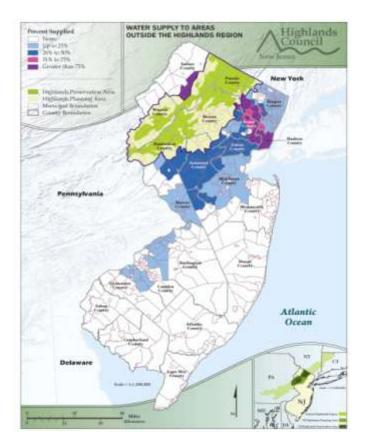
Dover Town, Morris County Alderman, Dover Town



Highlands Overview

Through passage of the Highlands Water Protection and Planning Act (Highlands Act) on August 10, 2004, the New Jersey Highlands Water Protection and Planning Council (Highlands Council) was created and charged with the important task of developing a Regional Master Plan (RMP) to restore and enhance the significant values of the abundant and critical resources of the Highlands Region. The Act establishes a fundamental goal to protect, restore and enhance water quality and water quantity in the Highlands Region and also includes important goals relating to the protection of agricultural viability, ecosystems, as well as scenic and historic resources.

The Highlands Act divided the 859,358-acre Highlands Region into the Preservation Area (414,965 acres), where conformance to the RMP is mandatory, and the Planning Area (444,394 acres), where conformance is voluntary. The Highlands Region has 88 municipalities in Bergen, Hunterdon, Morris, Passaic, Somerset, Sussex, and Warren Counties.



The Highlands Region supplies more than one half of New Jersey residents with drinking water supplies and thus a major purpose of the RMP is to "determine the amount and type of human development and activity which the ecosystem of the Highlands Region can sustain." The RMP establishes the capacity limitations for future growth within the Highlands Region related to both natural systems, such as protection of our drinking water supplies and natural ecosystems, and the built environment, such as wastewater and transportation infrastructure.

"...the New Jersey Highlands is an essential source of drinking water...for one-half of the State's population...contains other exceptional natural resources such as clean air, contiguous forest lands, wetlands, pristine watersheds, and habitat ... many sites of historic significance... abundant recreational opportunities."

The RMP embodies a regional vision for the Highlands Region and will be implemented at all levels of government, through conformance by municipalities and counties, financial, and technical assistance by the Highlands Council, and State and federal coordination.

The RMP, adopted by the Highlands Council on July 17, 2008, became effective on September 8, 2008. The Highlands Council is working intensely in partnership with all 88 municipalities and seven counties in the Highlands Region to design new resource protection methods and provide greater regional coordination. To this end, the Highlands Council initiated the RMP Plan conformance process (Plan Conformance) and has provided all Highlands municipalities and counties with important cutting edge scientific, technical and planning information to update master plans and land use ordinances to enable them to better meet the regional goals of critical resource protection and economic viability.

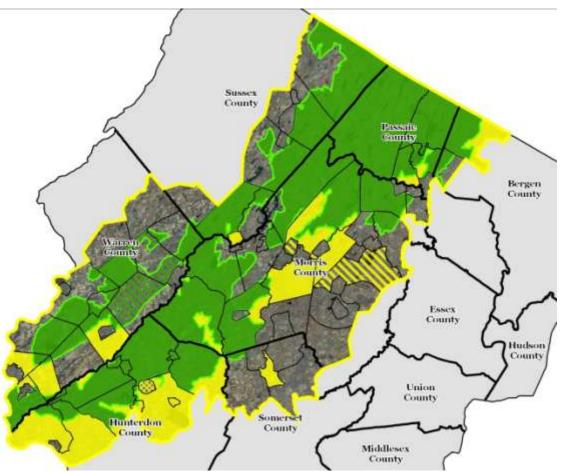
2009: The Year in Review

Plan Conformance

The primary accomplishment in 2009 by the Highlands Council was meeting the 15-month deadline, established by the Highlands Act, for municipalities to file plan conformance documents for lands in the Preservation Area.

Fifty municipalities representing 95 percent of the Preservation Area filed plan conformance documents by the deadline of December 8, 2009. Four counties also filed plan conformance documents in 2009; a fifth filed in January 2010. The remaining two counties and two municipalities with lands in the Preservation Area continue to work with the Highlands Council staff on plan conformance.

In addition, 23 of the 50 municipalities also filed documents to conform for their lands in the Planning Area, where conformance is voluntary and there is no deadline to do so. Four municipalities with lands solely in the Planning Area also have petitioned to conform, and two Planning Area municipalities submitted petition documents but at this time have not adopted resolutions to petition the Highlands Council. In total, 56 municipalities submitted documents in 2009, representing 395,660 acres in the Preservation Area and 153,942 acres in the Planning Area for a total of 549,602 acres.



Green indicates Preservation Area lands that have petitioned the Highlands Council for conformance; green stripes indicate Preservation Area lands that have not yet submitted petitions. Yellow indicates Planning Area lands that have petitioned for conformance; yellow stripes indicate Planning Area lands that have submitted conformance documents but have not yet petitioned; yellow cross-hatching indicates Planning Area lands where municipality has filed a petitioning ordinance.

The table below shows the dates Plan Conformance materials were received by the Highlands Council, and whether the petition applies to the Planning Area, Preservation Area, or both:

County or Municipality	Area	Date	County or Municipality	Area	Date
Bergen County	NA	12/7/09	Washington Township	Both	12/8/09
Mahwah Township	Both	12/8/09	Passaic County	NA	1/11/10
Oakland Borough	Pres	12/8/09	Bloomingdale Borough	Both	12/8/09
Hunterdon County	NA		Ringwood Borough	Pres	12/8/09
Alexandria Township	Both	12/8/09	Wanaque Borough	Both	12/8/09
Bethlehem Township	Both	12/7/09	West Milford Township	Pres	12/8/09
Bloomsbury Borough	Pres	12/8/09	Somerset County	NA	12/8/09
Califon Borough	Pres	12/8/09	Bedminster Township	Pres	12/8/09
Clinton Town	Both	12/7/09	Far Hills Borough	Plan	12/8/09
Clinton Township	Both	12/8/09	Sussex County	NA	12/22/09
Glen Gardner Borough	Pres	12/7/09	Byram Township	Both	12/8/09
Hampton Borough	Both	12/8/09	Green Township	Pres	12/8/09
High Bridge Borough	Plan	12/24/09	Hardyston Township	Pres	12/8/09
Holland Township	Both	12/7/09	Hopatcong Borough	Pres	12/8/09
Lebanon Borough	Plan	12/7/09	Ogdensburg Borough	Pres	12/8/09
Lebanon Township	Both	12/8/09	Sparta Township	Pres	12/8/09
Tewksbury Township	Both	12/8/09	Stanhope Borough	Plan	12/8/09
Union Township	Both	12/7/09	Vernon Township	Pres	12/8/09
Morris County	NA	12/7/09	Warren County	NA	
Boonton Township	Pres	12/8/09	Allamuchy Township	Pres	12/8/09
Chester Township	Both	12/7/09	Franklin Township	Pres	12/8/09
Denville Township	Both	12/8/09	Greenwich Township	Both	12/7/09
Jefferson Township	Pres	12/8/09	Hackettstown Town	Pres	12/7/09
Kinnelon Borough	Both	12/8/09	Harmony Township	Pres	12/8/09
Montville Township	Pres	12/8/09	Liberty Township	Pres	12/8/09
Mount Arlington Borough	Pres	12/8/09	Lopatcong Township	Both	12/7/09
Mount Olive Township	Pres	12/8/09	Oxford Township	Pres	12/8/09
Pequannock Township	Pres	12/8/09	Pohatcong Township	Both	12/8/09
Randolph Township	Both	12/7/09	Washington Township	Both	12/8/09
Rockaway Township	Both	12/8/09	White Township	Pres	12/8/09
Roxbury Township	Pres	12/8/09			

Parsippany-Troy Hills and Wharton, both in Morris County, submitted plan conformance documents by December 8, 2009, but have not adopted resolutions to petition the Highlands Council for plan conformance.

The municipal Plan Conformance activities were divided into seven modules, which, according to the Highlands Act, had to be submitted by December 8, 2009 for lands in the Preservation Area:

Municipal Build-Out, Land Use and Resource Capacity Analysis (Modules 1 and 2)

A municipality seeking to conform to the RMP will work with the Highlands Council to analyze the build-out potential under the Plan. The Highlands Municipal Build-Out Report uses a limiting factor analysis to examine Land Based Capacity (potential developable lands), Resource Based Capacity (Septic System Yield and Net Water Availability), and Utility Based Capacity (public water and wastewater). The Highlands Council has prepared 74 Highlands Municipal Build-Out Reports in partnership with municipalities. The reports are a capacity-based, parcel-level analysis of a municipality's potential for development if that municipality conforms to the Highlands Regional Master Plan. Even if that municipality chooses not to conform, the Highlands Municipal Build-Out Report will be an invaluable tool for municipal master plans, affordable housing plans, and waste water and water supply plans. The Highlands Municipal Build-Out Reports are posted on the Council website at:

http://www.highlands.state.nj.us/njhighlands/planconformance/buildoutreports.html.

Housing Element & Fair Share Plan (Module 3)

The RMP requires that conforming municipalities must prepare a Housing Element and Fair Share Plan in accordance with the both the requirements of the Fair Housing Act and the RMP to protect natural resources as well as meet the constitutional obligation to provide for affordable housing. On August 12, 2009, COAH adopted two resolutions providing further guidance to Highlands municipalities that are under COAH's jurisdiction. The first resolution granted a six month extension for the submission of a petition for substantive certification to June 8, 2010. Fifty-one Highlands municipalities were granted this extension. This action was consistent with the provision in Executive Order 114 to grant reasonable extensions of time to allow Highlands municipalities to address both the requirements of the Highlands Act and the Fair Housing Act. The second resolution, and guidance for same, approved the granting of a waiver to provide revised growth projections for those municipalities that conform to the RMP. COAH and the Highlands Council worked closely together to develop clear guidance for Highlands municipalities. The guidance relies upon the build-out analysis reports that are being completed by the Highlands Council for each Highlands municipality. Instructions for Module 3 are available at: http://www.highlands.state.nj.us/njhighlands/planconformance/Module 3 instructions final 082009.pdf.

Model Municipal Environmental Resource Inventory (Module 4)

In order to assist municipalities in the development of an updated Environmental Resource Inventory (ERI), the Highlands Council prepared individual draft inventories for each participating Highlands municipality. The Council then provided municipalities with an opportunity to update these draft inventories. Instruction for preparing the ERI can be found on the Highlands Council website at: http://www.highlands.state.nj.us/njhighlands/planconformance/mod_4_instructions.pdf.

Model Municipal Master Plan Highlands Element (Module 5)

The Council also prepared a model Municipal Master Plan Elements in order to assist Highlands municipalities. The Highlands Element sets forth the policies that guide the future land use development in a conforming municipality. It provides the rationale and framework for the adoption of land use

regulations that are protective of Highlands resources and consistent with the Highlands Regional Master Plan. See the draft Element on the Council website at:

http://www.highlands.state.nj.us/njhighlands/planconformance/mod 5 060209.pdf

Model Highlands Land Use Ordinance (Module 6)

The draft Model Highlands Land Use Ordinance was sent to municipalities and their professionals for review and comment. The Highlands Council also held informational sessions for municipalities on August 20th and 25th. Seventy-four municipal professionals attended the meetings and based on municipal comments, a Model Highlands Land Use Ordinance was released and can be found at http://www.highlands.state.nj.us/njhighlands/planconformance/model land use ord 0909.pdf.

Municipal Self Assessment, Implementation Plan & Petition (Module 7)

Sample municipal Petitions for Plan Conformance have been provided to municipalities with a detailed description of the requirements and schedule for Plan Conformance. Included are the model resolutions and ordinances for municipalities pursuing Plan Conformance. Training programs were held for municipal professionals on October 8th and 15th. Instructions can be found at:

http://www.highlands.state.nj.us/njhighlands/planconformance/mod 7 0909.pdf.

The County Plan Conformance process was similarly broken down into separate steps to facilitate the conformance process for counties:

Environmental Resource Inventory (Task A)

The Highlands Council prepared for each county an individualized draft Environmental Resource Inventory, then provided each county with the opportunity to update the Highlands Council with additional information. The County Environmental Resource Inventory followed the same format as the Municipal Environmental Resource Inventory, and instructions for preparing the ERI can be found on the Highlands Council website at:

http://www.highlands.state.nj.us/njhighlands/planconformance/mod 4 instructions.pdf.

Model Highlands Element for County Master Plans (Task B)

The Highlands Council provided conforming counties with a model Highlands Element for County Master Plans. The Highlands Element provides a rationale and a framework for the review and approval of land use and development activities over which the county has jurisdiction in a manner and location that is consistent with the protection of Highlands resources and with the Highlands Regional Master Plan. The Model Highlands Element for County Master Plans can be found here:

http://www.highlands.state.nj.us/njhighlands/planconformance/Model County Master Plan Highlands Element Sept09.pdf

Model Highlands Regulations for Development of County Lands and Facilities (Task C)

The Highlands Council provided counties with model Highlands Regulations for County Master Plans, which would address the goals, requirements and provisions of the Highlands Act and the Highlands Regional Master Plan. The Model Highlands Regulations are available on the Highlands Council website: http://www.highlands.state.nj.us/njhighlands/planconformance/Model County Regulations Oct09.pdf

Grant Programs

The Highlands Council created two new grant programs in 2009: the Plan Conformance Grant Program and the Water Use and Conservation Management Program.

Plan Conformance Grant Program

To fund Plan Conformance activities, the Highlands Council created the 2009 Plan Conformance Grant Program and authorized up to \$7.5 million in funding to cover the reasonable expenses related to conformance. Municipalities are eligible for the \$50,000 grant (with the possibility of up to \$100,000 based on demonstrated need) to assist with 2009 Plan Conformance activities. Counties are eligible for the \$20,000 grant (with the possibility of up to \$50,000 based on demonstrated need) to assist with 2009 Plan Conformance activities. Seventy-five municipalities and four counties applied for the 2009 Plan Conformance Grant Program.

Water Use and Conservation Management Grant Program

In pursuit of the Regional Master Plan's Goal 2B, to protect restore, and enhance water quality and quantity of surface and ground waters, and Objective 2B8c, requiring the development of Water Use and Conservation Management Plans, the Highlands Council on February 26, 2009, authorized the creation of the Water Use and Conservation Management Plan Grant Program. Under this program, Camp Dresser & McKee, Inc. was contracted to develop a Water Use and Conservation Management Plan for ten pilot project areas affecting up to twenty HUC14 subwatersheds in Highlands municipalities or counties for an amount not to exceed \$500,000.

Transfer of Development Rights Program

The Highlands Council is implementing a comprehensive Transfer of Development Rights (TDR) Program for the Highlands Region as one method to address landowners' equity concerns due to the effects of the Highlands Act. To assist in implementing and overseeing the Highlands TDR Program, the Highlands Act created the Highlands Development Credit (HDC) Bank.

On September 3, 2009, the HDC Bank adopted its operating procedures, which will govern the day-to-day operations of the Bank. These activities include recording and tracking all HDC transactions, monitoring the HDC market, providing information to the public about the Highlands TDR Program, and where appropriate, purchasing and selling HDCs. In addition, the Bank adopted Resolution 2009-06 authorizing the Bank to launch an initial HDC purchase program using some of the \$10 million in funding provided in Executive Order 114. This program seeks to aid landowners who are experiencing extenuating financial circumstances due to hardships exacerbated by the Highlands Act while the Highlands Council partners with municipalities to establish voluntary receiving zones.

The Highlands Council launched a HDC Estimator Tool on the website to provide an estimated range of HDCs, at http://maps.njhighlands.us/hgis/hdc/ to any parcel that is:

- Located in the Preservation Area and situated in Protection and Conservation Zones or environmentally-constrained subzones;
- Residentially zoned based upon Highlands Council composite zoning;
- At least five acres in size or, if less than five acres, are at least three times the minimum lot size in effect on 8-10-2004; and
- After accounting for pre-Highlands Act environmental constraints, had at least one lost development opportunity (i.e. at least one potentially buildable lot).

- Does not provide an estimated HDC range if non-residentially zoned, presently preserved, or parcel has not lost at least one development opportunity.
- Although a parcel may receive an allocation, this does not mean that that parcel is entitled to have its HDCs purchased by the Highlands Development Credit (HDC) Bank or on the private market.

Legislative Initiatives

On October 16, 2009, the Highlands Council suggested to the Governor and the Legislature two specific legislative amendments regarding the Highlands Transfer of Development Rights Program and the Garden State Preservation Trust dual appraisal program.

As currently enacted, the Highlands Act only permits a total of 218 municipalities to serve as voluntary receiving zones. Thus, one of the roadblocks to utilizing TDR is the inability of Highlands Region communities to take advantage of TDR receiving zones on a statewide basis. The Highlands Council supported an amendment to the Highlands Act to allow municipalities anywhere in the State to voluntarily agree to establish receiving zones for the transfer of development rights from sending zones in the Highlands Region, and Executive Director Eileen Swan spoke at the Senate Environment and Energy Committee in support of this amendment. In 2010, legislation was passed by the Assembly and Senate allowing Highlands TDR receiving zones to be created anywhere in the state, and is awaiting the governor's approval.

With regard to the dual appraisal methodology, the Highlands Council believes there is a vital need to use the GSPT to meet the open space and agricultural preservation needs of the Highlands Region and the State and address landowner equity issues in the Highlands. Landowner equity issues should be addressed through the extension of the dual appraisal methodology created in the GSPT through the Highlands Act. The Legislature designed the dual appraisal approach in the Highlands Act to ensure that willing landowners participating in the State's open space and farmland preservation programs obtain an appraisal based upon pre-Highlands Act values. The Highlands Council supported a reasonable extension, of at least five years, beyond the June 30, 2009 expiration of the dual appraisal method set forth in the Highlands Act. In March 2010, a dual appraisal extension bill was passed out of the Senate Environment and Energy Committee.

PSE&G, Tennessee Gas Highlands Act Exemptions Approved

In 2009, the Highlands Council led the examination of two Highlands Act Exemptions under Exemption #11 for the upgrade of existing projects through the Highlands Region in order to ensure the protections and standards of the Highlands Regional Master Plan would apply to the project in both the Preservation Area and the Planning Area. Each applicant prepared a Comprehensive Mitigation Plan to preserve Highlands resources.

On June 25, 2009, the Highlands Council approved a Highlands Act Exemption for Public Service Electric & Gas's proposed Susquehanna-Roseland 500-kV Transmission Line Project. The Highlands Council approval for the project was conditional upon a finding of need by the Board of Public Utilities. BPU ruled the project is necessary in February 2010.

As part of an amended application, PSE&G proposed a Comprehensive Mitigation Plan to protect and enhance the resources of the Highlands Region, which included the relocation of a proposed switching station, the implementation of protection, restoration and mitigation measures, the construction of 11 fewer towers, and \$18.6 million for the acquisition or stewardship of priority lands in the Highlands

Region. The Highlands Council vote also meant the protections of the Highlands Act and the Regional Master Plan applied to the project along its entire 26-mile existing right of way in both the Planning and Preservation Areas.

On November 12, 2009, the Highlands Council approved a Highlands Act Exemption for Tennessee Gas Pipeline Company's 300 Project. Under its amended application, Tennessee Gas Pipeline submitted a Comprehensive Mitigation Plan to protect the natural resources of the Highlands Region for impacts both inside and outside of the existing right of way.

For both projects, the Comprehensive Management Plans were designed such that project implementation will avoid, minimize and mitigate adverse impacts to Highlands Region resources and will achieve no net loss of Highlands resources. The Comprehensive Management Plans include the provision that the applicants will coordinate with the Highlands Council throughout the construction phase of the projects. The applicants committed to provide the Council with annual monitoring reports for three years following construction, or until such time as all restoration efforts are deemed successful by the Highlands Council. Further, the applicants will post performance bonds, with the dollar amount to be determined by the Highlands Council based on information from the Highlands Council, to ensure completion of the individual plans of the Comprehensive Management Plans.

New Members

The Highlands Council welcomed two new Council Members in 2009: Robert Holtaway, Mayor of Bedminster Township, Somerset County, and Michael Francis, a member of the Hopatcong Borough Council and the Sussex County Planning Board.



Transparency and Outreach

The Highlands Council is committed to sharing information with the public. Information about the Highlands Council is shared through its website and at regularly scheduled meetings that are advertised in local newspapers in accordance with the Open Public Meetings Act. The meeting schedule is posted on the Highlands Council website's calendar page. This page also makes available information from previous meetings, including agendas, resolutions, presentations, and other materials, as well as audio recordings and minutes of the meetings themselves. The website also provides information on projects reviewed by the Highlands Council, the activities of the Highlands Development Credit Bank and status of the Transfer of Development Rights Program, documents and other materials related to Plan Conformance and The Highlands Development Credit Estimator, unveiled in November 2009, which gives residential property owners the ability to see a range of how many credits their property may be entitled to receive if they enroll in the Transfer of Development Rights program.

In 2009, the Highlands Council held 10 public meetings to discuss and resolve a variety of issues concerning completion and implementation of the RMP; the Highlands Development Credit Bank held seven public meetings in 2009. All meetings provided opportunities for input from the Highlands Council staff, State agency representatives and the public. Additionally, Highlands Council staff attended, upon invitation, more than 50 public meetings in Highlands municipalities in 2009 to present information about the Regional Master Plan, Plan Conformance, and grants programs available through the Highlands Council, and to answer questions from local officials and members of the public. The Highlands Council also held several information sessions for municipal officials and professionals at the Highlands Council office to provide information about the Plan Conformance process.

Looking Ahead

The Highlands Council anticipates a very busy but fruitful year ahead. An aggressive agenda has been set as we continue to partner with local government on implementation of the Highlands Regional Master Plan to ensure the protection of New Jersey's water supply and the natural resources of the Highlands Region. Clean, plentiful water from the Highlands is critical to more than 5 million New Jersey residents, and to several of the state's largest employers, including the pharmaceutical and brewing industries. Priorities for 2010 include working with local governments on preparing Water Use and Conservation Management Plans and Housing Element and Fair Share Plans, identifying and approving redevelopment areas, and on stream and lake restoration plans. In addition, the Highlands Development Credit Bank will be considering the first



purchases under the Transfer of Development Rights program, and will continue to work with municipalities inside and outside of the Highlands Region to create voluntary TDR receiving zones.

The Highlands Council will continue to protect the resources of the Highlands Region while following the directives established by Governor Chris Christie – using its website, public meetings and other outreach methods to promote transparency in government and communication with stakeholders; coordinating its efforts with other State agencies; minimizing costs to local government through conformance grants; and continuing to respond to constituents and applicants in a timely and professional manner.

New Jersey Highlands Water Protection and Planning Council Statement of Activities and Financial Report for the period ending December 31, 2009

eneral Operating Budget FY09 - July 1, 2008 through June REVENUES:	<u>e 30, 2009</u>	Tax of 12
State of New Jersey Appropriation FY09	\$	2,300,000.00
Balance from FY08	\$	489,453.02
Miscellaneous Revenues & Reimbursements	\$	15,356.13
TOTAL	\$	2,804,809.15
EXPENDITURES:		ER. West
Salaries	\$	1,738,096.59
Materials and Supplies	\$	38,944.47
Other Operating Expenses	\$	211,528.64
Maintenance and Repairs	\$	235,071.24
Equipment, Additions, and Improvements	\$	100,253.36
Balance through June 30, 2009	\$	480,914.85
TOTAL	\$	2,804,809.15
eneral Operating Budget for Portion of FY10 - July 1, 2009	9 through Dec	cember 31, 2009
REVENUES:		
State of New Jersey Appropriation FY10	\$	2,227,000.00
Highlands Balance from FY09	\$	480,914.85
Miscellaneous Revenues & Reimbursements	\$	8,500.00
TOTAL	\$	2,716,414.85
EVDENIDITUDES.		
EXPENDITURES:	dt.	026 040 00
Salaries V. J. C. V.	\$	826,940.88
Materials and Supplies	\$	12,117.12
Other Operating Expenses	\$	53,240.16
Maintenance and Repairs	\$	2,658.40
Equipment, Additions, and Improvements	\$	8,891.06
Balance through June 30, 2010	<u>\$</u>	1,812,567.23
TOTAL	\$	2,716,414.85
egional Master Plan Budget for Portion of FY10 - July 1, 2	2009 through	December 31, 200
REVENUES:		
	<u>\$</u>	<u>1,005,984.37</u>
REVENUES:	<u>\$</u>	1,005,984.37 1,005,984.37
REVENUES: Balance From FY09		
REVENUES: Balance From FY09 TOTAL EXPENDITURES:	\$	1,005,984.37
REVENUES: Balance From FY09 TOTAL EXPENDITURES: Contracts Paid to Date	\$	1,005,984.37 70,393.82
REVENUES: Balance From FY09 TOTAL EXPENDITURES:	\$	1,005,984.37

