

NEW JERSEY STATE PLANNING COMMISSION
P.O. BOX 820
TRENTON, NEW JERSEY 08625-0820

PHILIP D. MURPHY
Governor

THOMAS K. WRIGHT *Chairman* 

SHEILA Y. OLIVER
LT. GOVERNOR

Donna A. Rendeiro Executive Director/Secretary

Resolution No. 2023-09

Page 1 of 3

Date: May 3, 2023
Patron: Thomas Wright

# RESOLUTION ADOPTING THE PLAN ENDORSEMENT PETITION FOR THE TOWNSHIP OF MIDDLE, CAPE MAY COUNTY AND DESIGNATING TWO REGIONAL, THREE VILLAGE, AND A HAMLET CENTER, AND TWO COMMERCIAL NODES.

WHEREAS, pursuant to the State Planning Act, N.J.S.A. 52:18A-196 et seq. (the Act), the State Planning Commission (the Commission) has prepared and adopted a State Development and Redevelopment Plan (the State Plan) which includes a State Plan Policy Map; and,

**WHEREAS,** in adopting the State Plan, the Commission has utilized the concept of centers as the organizing planning principle for achieving a more effective and efficient pattern of development in the State of New Jersey; and,

WHEREAS, the State Plan identifies and defines five types of centers: Urban Centers, Regional Centers, Town Centers, Village Centers, and Hamlets; it also identifies and defines Cores and Nodes and sets forth policies regarding the identification, delineation, development, and redevelopment of those entities; and,

**WHEREAS,** the Commission is empowered, pursuant to N.J.S.A. 52:18A-203, to adopt rules and regulations to carry out and implement its statutory responsibilities and purposes; and,

WHEREAS pursuant to its authority under N.J.S.A. 52:18A-203, the Commission has adopted regulations, set forth in N.J.A.C. 5:85, that establish procedures for the filing of petitions with the Commission for the purpose of, *inter alia*, seeking Plan Endorsement, N.J.A.C. 5:85-7.1 et seq., and amendments to the State Plan Policy Map, N.J.A.C. 5:85-8.1 et seq., as a means to implement the State Plan and to foster cooperation and coordination of planning activities between the relevant State agencies and county and local governments; and,

**WHEREAS,** in March 2021, the Township of Middle (Township), in Cape May County contacted the Office of Planning Advocacy (OPA), to seek Plan Endorsement; and,

Resolution No. 2023-09 Date: May 3, 2023

Page 2 of 3

**WHEREAS,** the petition and supporting documents were received and comprehensively reviewed by the relevant State agencies represented on the Commission; and,

Patron: Thomas Wright

WHEREAS, in reviewing the petition, the Commission finds that the Township has made significant progress in the commitment to comprehensive planning and sustainable land use, which will be further advanced through receiving Plan Endorsement; and,

WHEREAS, the Township and the Staff and Executive Director of OPA, in consultation with the relevant State agencies, have collaborated and refined the Center boundaries, Nodes and Planning Areas, as shown in the Maps, EXHIBITS A, B, C, D, E, F, G, and H, attached hereto; and,

WHEREAS, at the same time, OPA prepared a Planning Implementation Agreement (PIA) in association with this Petition, which sets forth the outstanding actions for the relevant State agencies and the Township to take in order to retain Plan Endorsement, including the timeframe(s) for completion of those requirements and the steps to be taken by the relevant State agencies to review and support the Township's Petition for Plan Endorsement; and,

**WHEREAS** the PIA has been negotiated and agreed upon between the relevant State agencies and the Township, a copy of the PIA is attached as EXHIBIT I; and,

WHEREAS, on April 19, 2023, OPA presented the Recommendation Report and draft PIA to the Plan Implementation Committee (PIC), which reviewed and considered the Petition, concurred with the recommendation to approve the Petition and proposed PIA, and moved the Petition for consideration by the full Commission; and,

WHEREAS, the Township formally adopted the attached PIA on April 17, 2023; and,

**WHEREAS,** the PIC has recommended that the Commission approve the Petition, grant Plan Endorsement, and formerly amend the State Plan Policy Map, per EXHIBITS A, B, C, D, E, F, G, and H, attached hereto; and,

WHEREAS, the Commission has determined the Petition submitted by the Township including proposed changes to the State Plan Policy Map designations, Center boundaries and Nodes as negotiated by OPA, the Township, and the relevant State agencies, and shown in EXHIBITS A, B, C, D, E, F, G, and H, is consistent with the State Plan.

**NOW, THEREFORE, BE IT RESOLVED,** that the Commission hereby affirms the Executive Director's determination that the Petition for Plan Endorsement is consistent with the State Plan and approves the Petition for Plan Endorsement submitted by the Township; and,

**BE IT FURTHER RESOLVED,** that the Commission acknowledges that the PIA memorializes the agreed-upon planning implementation mechanisms; reflects a commitment, on the part of the Township to implement its plan; reflects a commitment on the part of the relevant State agencies to provide agreed-upon benefits; and reflects a commitment on the part of the Township and the relevant State agencies to work together to effectively

Resolution No. 2023-09 Date: May 3, 2023

Page 3 of 3

Patron: Thomas Wright

implement the goals, strategies and policies of the State Plan; and,

**BE IT FURTHER RESOLVED,** that the Commission hereby authorizes formal amendments to the State Plan Map in the Township, as shown in EXHIBITS A, B, C, D, E, F, G, and H; and,

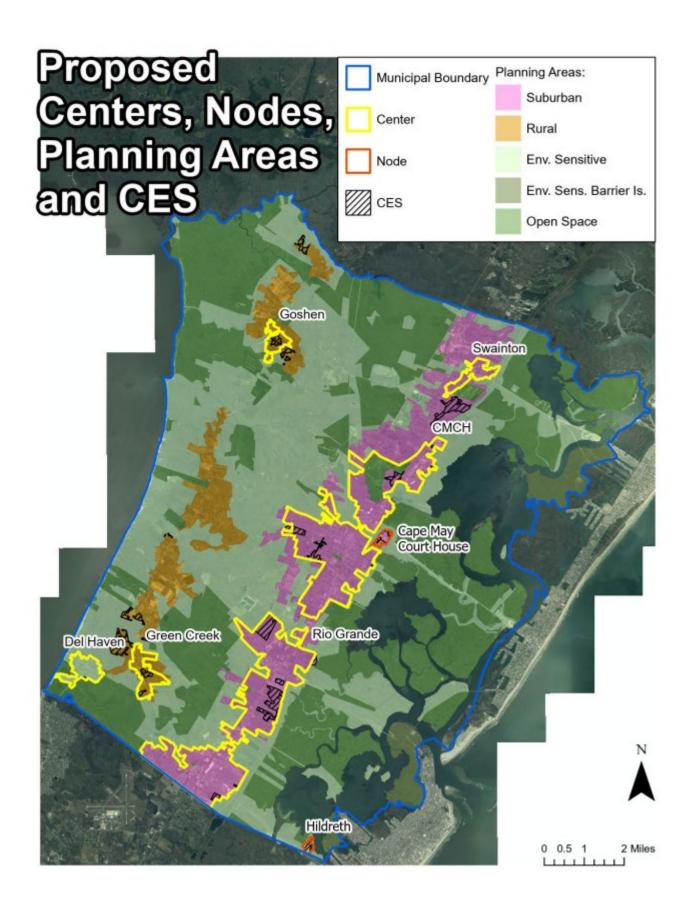
**BE IT FURTHER RESOLVED,** that in approving the Petition and granting Plan Endorsement, it is understood that the Commission's endorsement may be revoked if the Commission determines that the Township has made substantial changes to its endorsed plan without adhering to the rules governing Plan Endorsement, N.J.A.C. 5:85-7.1 et seq., and amending the State Plan Policy Map, N.J.A.C. 5:85-8.1 et seq., or substantially violated the terms of the PIA, EXHIBIT I, so that the plan of the Township is no longer consistent with the State Plan.

**BE IT FURTHER RESOLVED**, that the Commission authorizes the Executive Director to take all actions necessary to affect the Plan Endorsement approval reflected in the supporting documentation attached hereto.

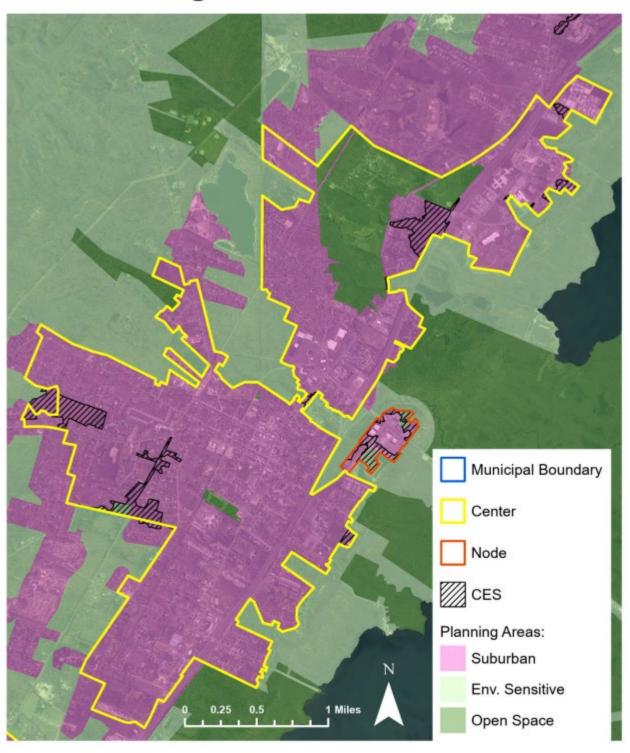
I hereby certify that this resolution was duly adopted by the State Planning Commission at its meeting on May 3, 2023

Donna A Rendeiro, Secretary State Planning Commission

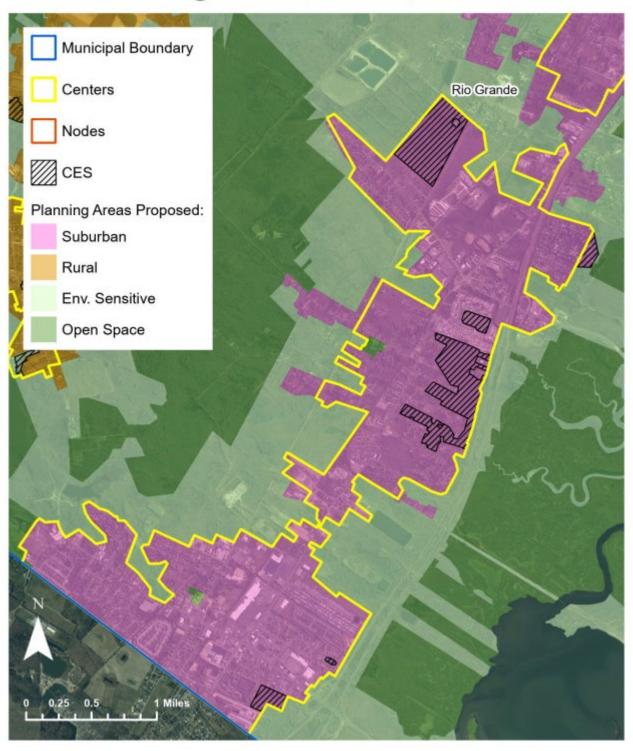
Dated: May 3, 2023



# Cape May Court House Proposed Planning Areas, Center, and CES



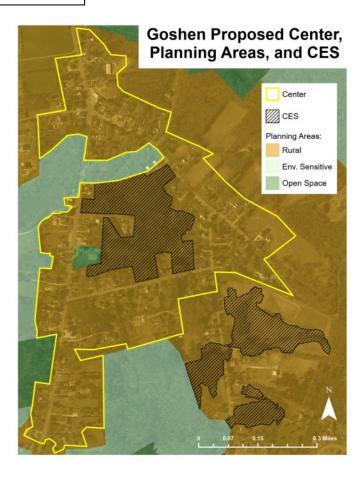
# Rio Grande Proposed Planning Areas, Center, and CES



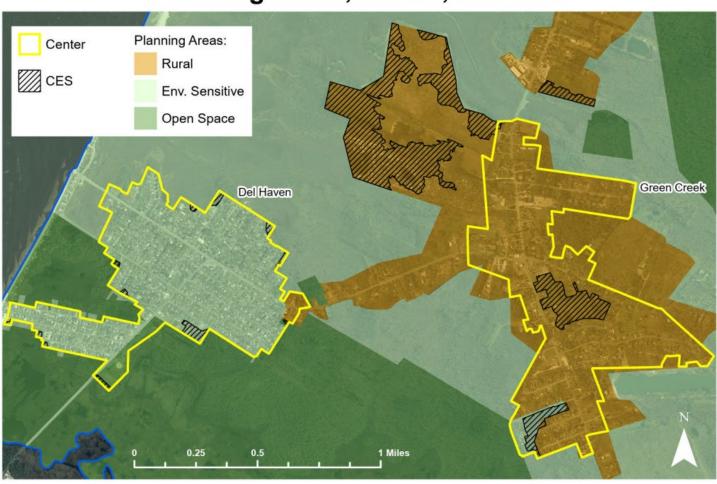
### **Swainton Proposed Planning Areas and Center**



#### **Exhibit E**

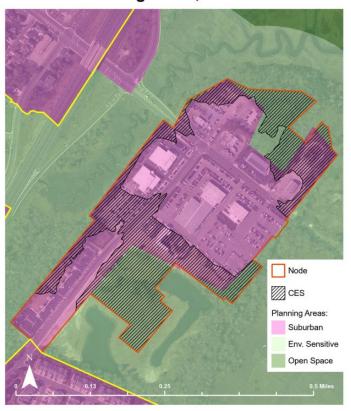


## Del Haven and Green Creek Proposed Planning Areas, Center, and CES

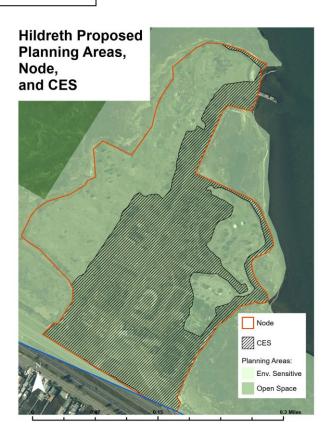


### Exhibit G

Cape May Court House Proposed Node, Planning Areas, and CES



### Exhibit H



Page 1

	PIA Middle FI	NAL 4	-17-23	ragei			
#	Topic	Req (*)	Activity	Local Effort	Assistance	Time Frame	Comments
A1	Administrative	•	One year from endorsement and biennially thereafter, report to the SPC about the status of planning efforts, ordinance adoption and other accomplishments from the PIA.	Planning Board and governing body	OPA	1st Due May 3, 2024 (?); then May 3rd, 2025, 2027, 2029, 2031, 2033	First year = Annual Report then Biennial Reports for the next 8 years. (Include status on PIA actions, any land use ordinances and site plan applications/approvals).
A2	Administrative		After adoption, Middle shall submit to OPA any new or modified land use ordinance and/or planning	Planning Board and governing body	Technical assistance	Include in Biennial Report.	Include in reports planning, land use or relevant items beyond the PIA actions.
B1	Public Info & Community Engagement		Continue to support the Middle Township enlist them to work on the PIA actions as		Governing body, Green	ongoing	Middle has been Certified Bronze three times, most recently in 2022 and could hit Silver and maybe a Gold Star with this
B2	Public Info & Community Engagement		Many of the following actions would benefit from public engagement, education about issues, resident assistance with actions, participation in decision making and support for a path to resiliency and sustainability. An early action should be a public forum(s) designed for short and longtern public engagement.	Governing body, Planning Board, Green Team, chamber(s), churches, schools, other local and regional organizations as partners/invitees.	OPA, DEP, local groups & regional NGOs/univ ersities	Periodically thereafter to update/engage residents on progress on key issues.	Forum(s) should be designed with a well developed outreach element to ensure equitable inclusion and meaningful turn out and facilitated to maximize results.
C1	Climate Resilience Planning	•	Develop, adopt, and implement a climate change-related hazard vulnerability assessment (CCRHVA) that meets the requirements of the MLUL per P.L.2021, c.6.	Planning Board, OEM, Green Team	DEP/SJ, NJ Adapt, OPA , DEP	Within 4 years	Gather Middle's HMP Annex and other relevant maps/documents, use NJ Adapt to compile vulnerability data for MLUL compliance. It needs to address climate impacts for temperature, precipitation, flooding, heat island, wildfire protection including vulnerability of public and private potable wells, utility sites, facilities, equipment, conveyance piping, overhead utility lines, etc. that may be vulnerable to climate impacts or other environmental hazards. Findings from the CCRHVA should guide strategies/actions to increase resilience and reduce risk.
C2	Climate Resilience Planning	•	Review lupdate the Flood Damage Protection Ordinance with the current NJ Coastal Model Ordinance (revised 2022) at https://www.nj.gov/dep/floodcontrol/modelord.htmin order to be NFIP compliant.	Planning Board and governing Body	DEP	1-2 years contingent on DEP	Middle's Flood Loss ordinance is from 2017 and needs revision. NJDEP updated the model ordinance in 2022 to be compliant with NFIP.

Page 2

C3	Climate Resilience Planning	Review the Blue Acres Program and see if it might be an option for any Non-mitigated repetitive loss properties in the community.	Governing body	DEP, OEM, FEMA		Middle has 79 Repetititve loss properties and 14 Severe Repetitive Loss properties. 21 properties have been mitigated. (920 NFIP policies with
C4	Climate Resilience Planning	Consider participating in the CRS program and potentially address Repetitive Loss (RL) and Severe Repetitive Loss (SRL) properties and other vulnerabilities.	Governing body	DEP, OEM, FEMA, NJCC		\$9,372,842 in losses during participation). Per 2021 HMP Annex. Consider joining the NJ Coastal Coalition to gain assistance for CRS and potentially join the Multi-juristictional Public Participation and Information group (MJPPI)
D1	Land Use	Review plans and ordinances and remove impediments to, and encourage, green design throughout the community. Make necessary modifications to ensure that innovative and sustainable construction alternatives and materials (such as green roofs) are permitted. May also consider approving incentives for using innovative roofing alternatives and materials.	Planning Board, governing body & Green Team	OPA, NJDEP technical assistance	1-3 years	Sustainable Jersey points and support. (Middle has an active Green Team that could help with this and many other actions.) (See Downe Twp's green design ordinance.)
D2	Land Use	<ul> <li>Review and update Master Plan and all associated elements to consider climate resiliency and socially vulnerable populations.</li> </ul>	Planning Board, governing body & Green Team	DEP, Sustainabl e NJ	1-3 years after CCRHVA	Sustainable Jersey points and support. Address MLUL requirements.
D3	Land Use	The municipality shall enhance its zoning regulations and building codes to encourage building outside of the flood zone and to minimize construction in flood prone areas to reconstruction of existing buildings. Flood zone area new construction or redevelopment of existing buildings should avoid high density concentration in areas of severe flooding. Placement of critical facilities and utilities in flood zones should be avoided whenever possible. Affordable housing should be sited to avoid flood zone and hazardous areas.	Planning Board	DEP (Bureau of Climate Resilience Planning)	1-3 years After CCRHVA	Flood damage prevention ordinance was passed in 2017 and needs revision (see C3). NJDEP Updated the model ordinance in 2022 to be compliant with NFIP.
D4	Land Use	Consider adopting an Accessory Dwelling Unit (ADU) Ordinance in residential zones.	Planning Board			

Page 3

D5	Land Use		Review the 2021 Open Space & Recreation Plan (DSRP) for climate change considerations.	Work with County, neighboring communities, DEP, NGOs and OPA for planning/support.	County and Green Acres Funding as applicable.	1-2 years for plan 1-3 years after plan for first projects implementaion.	Incorporate climate change considerations as needed into plan. Petitioner will work closely with Green Acres, local advisory committee, County, and property owners to negotiate the purchase of properties to be permanent open space. (ROSI) Be sure to maintain consistency with the county OSRP.
D6	Land Use	•	Add appropriate Flood Hazard and Critcal Environemant! Site Overlay Zone(s) per the new mapping to Zoning Ordinance/Map where CESs occur.			Within 2-3 year of PE	The zoning ordinance shall be amended to include overlays that follow the CES (Critical Environmental Sites) map layer. In FEMA's 1% flood areas, vulnerable uses will be excluded (including no residential in commercial nodes) and relevant floodplain building restrictions enforced. In areas designated CES due to habitat (based on DEP's Environmentally Sensitive Areas of 25 contiguous acres - ESA25), a Habitat Suitability Determination that finds no adverse impact on key species shall be required in order to consider a site plan for approval.
D7	Land Use	•	Implement affordable housing/ spending plan based on Settlement Agreement.	Governing body, planning board	DCA, Fair Shair	1-3 years	
D8	Land Use		Develop a Vacant Land Inventory and identify any unoccupied structures that would lend themselves to affordable housing.	Planning Board, governing body & Green Team			
D9	Land Use	•	Reconcile and update Area in Need of Redevelopment and Area in Need of Rehabilitation Data	Planning Board	DCA, OPA	Reconcile after PE and update ongoing	Ensure that data is maintained and accurate
E1	Energy		Public EV charging infrastructure feasibility and supporting ordinances	Governing body & Green Team	DCA, BPU, DEP, SJ possible \$\$	1-2 years	It looks like Middle still needs to adopt the required EV ordinance. Sustainable Jersey points and support.

			rage 4			
E2	Energy	Make your town EV Friendly (choose 3) "update zoning ordinances to require pre- wiring for EV chargers for a redevelopment plan or for a specific zone(1-2 yrs); "Adopt a PEV ordinance to include regulation/design standards for EVSE, EV parking spaces and design guidelines for installation of EVSE (1-2 yrs); "Training for local officials and require local first responders to participate in PE and EVSE education (1-2 yrs); "Incentivize EV ready - by reduce or waive permit fees and recognize businesses/entities that do it (2-3 yrs);	Governing body & Green Team	BPU, DEP, SJ possible \$\$	1-2 years	Must meet the PE required 3 items in this action. Sustainable Jersey points and support.
E3	Energy	*Commitment from 3 or more places for Develop a community GHG Reduction Action Plan, including GHG reduction actions should be incorporated into land use element of master plan. 1) Conduct Local Government Energy Audit (LGEA) of municipal facilities and operations, at a minimum, and community-wide audits, if feasible, and 2) using the results of these audits, develop action plans for reducing municipal energy consumption and GHG emissions - use NJ's 2020 GHG emissions reduction target as a goal	Planning Board, governing body & Green Team	Bd of Public Utilities (BPU) Clean Energy Program	3 years with phasing	The regional MPO prepared a greenhouse gas (GHG) inventory. This inventory provides county and municipallevel GHG emissions information for various major community sectors/activities (e.g., residential, transportation, waste generation). Middle can acquire its local inventory data and use it as a baseline Sustainable Jersey points and support BPU provides funding for municipal energy audits: (http://www.njcleanenergy.com/commer cial-industrial/programs/local-government-energy-audit
E4	Energy	<ul> <li>Energy Tracking &amp; Management – establish energy use baselines, tracking, mgt &amp; reporting systems</li> </ul>	Planning Board, governing body & Green Team		2-3 years	https://www.sustainablejersey.com/actio ns/#open/action/482
E5	Energy	<ul> <li>Greening the municipal fleet:         <ul> <li>Fleet Inventory and target for green</li> <li>fleet conversion.</li> </ul> </li> </ul>	Governing body & Green Team	BPU, DEP, SJ possible \$\$	wlin 3 years	Sustainable Jersey points and support
E6	Energy	Renewable Energy Generation: Onsite Solar or "Geothermal system or "buy electric from a renewable source or "community solar project or "Renewable Energy Aggregation	Governing body & Green Team	BPU, DEP, SJ possible \$\$	1-3 within 6 years	Sustainable Jersey points and support
E7	Energy	Implement energy efficiency Measure for facilities	Planning Board, governing body & Green Team		1-4 yrs	Sustainable Jersey points and support

			rages			
E8	Energy	Greening the municipal fleet: Trip optimization software Proper vehicle maintenance Driver training purchase electric vehicles to achieve 20% reduction in fuel use w/in 4 years.	Governing body & Green Team	BPU, DEP, SJ possible \$\$	recommended	Sustainable Jersey points and support
F1	Conservation	NJUFCP accreditation, a Tree Protection Ordinance and/or Tree Risk Assessment Plan.	Planning Board, governing body & Green Team	DEP;Sustai nable Jersey	2-3 years	Middle has and should maintain.
F3	Conservation	<ul> <li>Adopt a Water Conservation         Ordinance that is mutually agreeable to the municipality and DEP     </li> </ul>	Governing body & Green Team	DEP, OPA, SJ	2-3 years	Sample ordinance provided.
F4	Conservation	Review existing plans and enhance Conservation/Habitat Conservation element and or a section in the OSRP Plan (see Action #D5, above) addressing conservation and habitat protection measures. Coordinate with county and surrounding municipalities to expand corridors of open space and natural features to support habitat connectivity.	Governing body & Open Space Preservation Committee, Planning Board, Green Team	DEP technical assistance and funding	Possibly in conjunction with OSRP and ERI. Complete in 1-4 years	NJDEP Connecting Habitats Across NJ (CHANJ) mapping can be of assistance to identify potential corridors https://www.njfishandwildlife.com/ensp/ chanj.htm Be sure to incorporate climate change considerations and identify the CESs in relevant maps.
F5	Conservation	* Update the Environmental Resource Inventory ERI, especially climate change observations and concerns. DEP can assist with identifying what to include.	Planning board, Governing body & Green Team	DEP, ANJEC, SJ, Geoweb, NJ Adapt	3-5 years After CCRHVA	ERI shouldinclude climate impact considerations, findings from the CCRHVA, and CES overlays as appropriate.
F6	Conservation	Review and update as necessary the inventory of contaminated sites in Middle and identify if any of these Known Contaminated Sites (KCS) within the proposed center also meet the DEP definition of a brownfield site.	Planning Board, governing body & Green Team	Data miner	1-4 years After CCRHVA	Review and update with climate impact considerations, findings from the CCRHVA, and CES overlays as appropriate. Middle should follow the mapping and inventory provided by the NJDEP.
F7	Conservation	<ul> <li>Adopt a Stream Corridor/Riparian</li> <li>Zone Ordinance</li> </ul>	Governing Body		1-2 years	Sample provided
GI	Transportation & Circulation	<ul> <li>Adopt a Complete &amp; Green Streets         Policy and Implementation Plan into             the Circulation Element of the Master             Plan.     </li> </ul>	Planning Board, governing body & Green Team	NJDOT, SJ	2-4 years	Model ordinances to be provided. Minor edits are acceptable.

Page 6

G2	Transportation & Circulation	* Update the Circulation Element of Master Plan to address opportunities for shared parking, goods movement, and improvements to transit and circulation with continued growth in the community. Encourage non- vehicular transportation.	Planning Board	NJDOT, SJTPO	4 years	Middle agrees to work on the Circulation Element.
G3	Transportation & Circulation	Coordinated assistance in preparation and implementation of bike/ped studies to update the vehicular and pedestrian circulation.		NJDOT, SJTPO, Cape May Co Planning, Vorhees		
G4	Transportation & Circulation	Reevaluate the 2011 Baker Transportation Study and update with resiliency considerations. Revamp G5-G12 as needed based		Middle with NJDOT, SJTPO, CM Co,		
G5 (old NJDOT1)	Transportation & Circulation	Construct key paper streets Improvements listed in the Transportation Improvement Study	Middle Township			
G6 (old NJDOT2)	Transportation & Circulation	Develop western alternative roadway to Route 9	Middle Township, coordinating with landowners			
G7 (old NJDOT4)	Transportation & Circulation	Develop new roadway of Shunpike Road extension	Cape May County or Middle Township			
G8 (old NJDOT15)	Transportation & Circulation	Adopt access management ordinance	Middle Township			
G9 (old NJDOT16)	Transportation & Circulation	Adopt shared parking ordinance	Middle Township			
G10 (old NJDOT17)	Transportation & Circulation	Adopt street connectivity ordinance	Middle Township			
G11 (old NJDOT 19)	Transportation & Circulation	Pursue installation of sidewalks on priority roadways	NJDOT, CM County, Middle Twp			
G12 (old NJDOT20)	Transportation & Circulation	Investigate signal optimization along Route 9 on summer weekends	Middle Twp w/NJDOT			
H1	Transit	Improve transit options		NJT		
l1	Infrastructure	Review and update as necessary Utilities Element of the Master Plan. Confirm the condition and capacity of the stormwater drainage system and water supply. Incorporate climate change implications.	Planning Board, water purveyor, county MUA, private water ompanies	DEP	2-4 years after CCRHVA (With Reexam)	New utility lines and associated infrastructure should be planned to avoid flood prone areas and existing utility infrastructure currently in or projected to be flood prone in the future should be addressed.
12	Infrastructure	* County should be currrent with its WMP with a local chapter and a new FWSA map pursuant to 7:15-4.2 (c)	County	NJDEP		WMP submitted in 2019.

				Page /			
13	Infrastructure	•	Evaluate and update regularly the Stormwater Management Plan and Ordinance for consistency with the current Stormwater Management Rules. Be sure to submit MS-4 Permit reports each May. Be aware of local TMDLs.		DEP and other agency technical & financial support for SW		SPPP should be up to date and submit MS4 reports each May. Middle updated its stormwater ordinance in 3/2021.
14	Infrastructure		Adopt an Impervious Surface Reduction Ordinance – incorporate expected increases in precipitation and temperature related to adverse impacts of climate change: o Include measures to manage stormwater on-site rather than as runoff o Future redevelopment projects shall incorporate means to minimize and/or reduce new and/or existing impervious surfaces.	Governing body	NJDEP		
J1	Sustainability		Develop green building and sustainable design guidelines for new development – consider requiring "green buildings" (LEED, Green Globes) in redevelopment areas, to the extent practicable.	Planning Board, governing body & Green Team	sı		Sustainable Jersey points and support
J2	Sustainability		Modify zoning code and permit forms/process to streamline to encourage solar, wind and geothermal.	Planning Board, governing body & Green Team	DEP, BPU, SJ	1-3 years	Middle has renewabel energy ordinance; review to be sure it meets all crityeria of SJ Action. Sustainable Jersey points and support. Address MLUL
J3	Sustainability		MLUL encourages municipalities to include a Sustainability Element in their master plan to hand initiatives for achieving sustainability goal include: Define what sustainability and resilien community • Statutory basis for a sustainability relates to other elements of the plan • Docum activities • Summarize existing conditions and environmental justice (EJ) concerns and any assessment like greenhouse gas • Document sustainability policies and programs and accoinventories, energy use assessments, or public Establish a vision for local sustainability and reasuccinct statement • Establish sustainability and objectives • Develop strategies and action sustainability objectives, typically organized by land use, transportation, energy, water, waste, performance measures and metrics for tracking objectives • Assign responsible parties for im This could be expanded to be a Climate Actional contents.	nelp establish policies ls. Components noe mean to your ty element and how it lent public engagement ltrends, including any available baseline community's existing implishments ic health inventories and resilience goals ns for achieving y topic area, such as etc. • Establish ng progress toward plementation actions •	Green Team - DEP, Sustainabl e Jersey, DVRPC, OPA	Report on progress in biennial review	Sustainable Jersey points.

J4	Sustainability	Review recycling code to ensure	Page 6			Middle has an extensive recycling code
		consistency.				and Green Team support for residents.
K1	Economic Development	Promote economic sustainability through coordinated planning with business and property owners and neighboring communities. Develop plans for center-based/walkability improvements and support economic development initiatives including historic preservation, façade and rehabilitation grant program, wayfinding signs, coordinated marketing efforts, etc.		County, Chambers, NGOs, NJ Tourism, USDA, and others	Ongoing	Coordinate marketing efforts with neighboring communities. Engage NGC and business interestes in discussions, event coordination and marketing campaigns.
K2	Economic Development	Consider a Farmland Preservation Plan strategy to support remaining farmland and farm operations.		NJDA		Look at ensuring preservation/functionality of remaining farms. Make use of exisiting county plans.
L1	Historic Resources	Review and update Historic Preservation element. Historic structures should be protected with enhanced stormwater management plans and flood minimization plans.	Governing body	SHPO, County, Historical Societies	Report on progress in biennial review	Review the NJ Historical Commission's grants: https://nj.gov/state/historical/higrants.shtml and Historic Trust https://www.nj.gov/doa/njht/ Work with SHPO to develop planning documents guidance: https://www.nj.gov/dep/hpo/images/_NULT_DG_32_v2_ID14078r.pdf
L2	Historic Resources	Prepare a Historic Preservation Plan, updating historic resources inventory, then prepare and adopt a historic preservation ordinance defining the roles and responsibilities of a potential Historic Preservation committee.		SHPO, County	Report on progress in biennial review	
M1	Planning	* Update the Community Facilities Plan	Planning Board	Technical assistance	3 years	
M2	Planning	5 yr capital improvement plan per				
N1	Environmental Justice	Develop a Municipal EJ Action Plan. Follow the requirements of EO23 pursuant to NJDEP guidelines to review, identify, and update documents as necessary.		NJDEP	1-3 years after provision of guidance	Monitor for changes in municipality that may warrant more environmental justice actions in the future. NJDEP EJ Guidance at https://dep.nj.gov/ej/